

Gunter

GRAYSON COUNTY COMMUNITY MITIGATION PLANNING TEAM MEMORANDUM OF UNDERSTANDING

1. Purpose

As part of the Grayson County Community Mitigation Planning Program, a Memorandum of Understanding ["MOU"] must be executed between Grayson County ["hereinafter referred to as "the County"] and each participating City of Grayson County ["hereinafter referred to as "the Cities)".] The Plan created as a result of this MOU will be presented to the County and all participating cities' governing bodies for approval and adoption.

When adopted, the Mitigation Action Plan will provide guidance to the participating Cities and the County. Adopted plans serve as guides only and do not include a specific commitment by the jurisdictions. All adopted plans should address land use, community facilities, and transportation networks. Priority projects will be considered by the local jurisdictions for local funding and as a basis for requests for grants from the State and Federal government.

The intent of this MOU is to ensure that the mitigation action plan is developed in an open manner involving neighborhood stakeholders and that it is consistent with City and County policies, objectives and is an accurate reflection of the values of the community. This MOU sets out the responsibilities of all parties. The MOU identifies the work to be performed by the planning team, the Cities and the County.

Responsibilities

- a. Ensure that the Grayson County Community Mitigation Planning Team includes representatives for neighborhood stakeholders groups, including all residents, neighborhood associations, community groups, property owners, institutions, businesses, schools, etc. Each participating city must provide at least one representative to the County team and provide active support, input and attendance at program meetings.
- b. Attend regular meetings of the planning team as coordinated by Grayson County.
- c. Assist Grayson County staff with identifying hazards and estimating potential losses from future hazard events. [Note: this relates to and requires an all-hazards approach not just flood hazards]
- Assist Grayson County in developing and prioritizing mitigation actions to address the identified risks.
- e. Assist Grayson County in coordinating public meetings to develop the plan.
- f. Identify the community resources available to support the planning effort.
- g. Assist with recruiting participants for planning meetings, including the development of a community-wide mailing list and distribution of meeting

- h. Gain the support of neighborhood stakeholders for the recommendations resulting from the planning process.
- i. Submit the proposed plan to all city departments for review and comment and work with Grayson County to incorporate the resulting comments into the proposed plan.
- j. After adoption, appoint members to a Coordinating Committee to monitor and work toward plan implementation.
- k. After adoption, publicize the plan to neighborhood interests and ensure new community members are aware of the plan and its contents.
- I. Subsequent to State of Texas and FEMA approval of the plan, assume responsibility for bringing the plan to life by ensuring it remains relevant: by monitoring progress, through regular maintenance and implementation projects.

- a. Assign a lead planning staff member to provide technical assistance and necessary data to the Grayson County Community Mitigation Planning Team.
- b. Schedule, coordinate and facilitate community meetings with the assistance of the planning team.
- c. Provide any necessary materials, handouts, etc., necessary for public planning meetings.
- d. Work with the planning team to collect and analyze data and develop goals and implementation strategies.
- e. Prepare, based on community input and team direction, the first draft of the plan and provide technical writing assistance for review, editing and formatting.
- f. Coordinate with stakeholders within the cities and the unincorporated areas of Grayson County during plan development.
- g. Submit the final plan to the State of Texas and provide follow up technical assistance to the Grayson County Community Mitigation Planning Team to cure any noted deficiencies subsequent to the review of the plan by the State of Texas.
- h. Upon approval by the State of Texas, submit the plan to FEMA and provide follow up technical assistance to the Grayson County Community Mitigation Planning Team to cure any noted deficiencies subsequent to the review of the plan by FEMA.
- i. Coordinate adoption and final approval process by all City Councils and the Commissioners Court of the approved FEMA plan.

- j. Submit final plan, with adoption documentation and approval signatures for all participating jurisdictions, to the State and FEMA and ensure plan is noted as complete and approved by both agencies.
- k. Prepare for and attend City Council/Commissioners Court/public meetings during plan consideration and plan adoption process.

| NAME OF ENTITY: | City of Gunter | | |
|---------------------|--|--|--|
| Signature: | Muly Mills | | |
| Printed Name: | Mark A. Millar | | |
| Title: | Mayor | | |
| Date: | 3/9/2009 | | |
| ENTITY REPRESENTA | TIVE FOR PLANNING TEAM: (required) | | |
| Name: | Kevin Price | | |
| ENTITY ALTERNATIVE | REPRESENTATIVE FOR PLANNING TEAM: (required) | | |
| Name: | Jim Owen | | |
| ENTITY ADDITIONAL R | EPRESENTATIVES: (optional) | | |
| Name: | Jeff Banks | | |
| Name: | John Schmitt | | |
| Name: | Charles Skeen | | |
| | Leilani Holloway | | |
| | Dan Moody | | |

Pottsboro

GRAYSON COUNTY COMMUNITY MITIGATION PLANNING TEAM MEMORANDUM OF UNDERSTANDING

1. Purpose

As part of the Grayson County Community Mitigation Planning Program, a Memorandum of Understanding ["MOU"] must be executed between Grayson County ["hereinafter referred to as "the County"] and each participating City of Grayson County ["hereinafter referred to as "the Cities)".] The Plan created as a result of this MOU will be presented to the County and all participating cities' governing bodies for approval and adoption.

When adopted, the Mitigation Action Plan will provide guidance to the participating Cities and the County. Adopted plans serve as guides only and do not include a specific commitment by the jurisdictions. All adopted plans should address land use, community facilities, and transportation networks. Priority projects will be considered by the local jurisdictions for local funding and as a basis for requests for grants from the State and Federal government.

The intent of this MOU is to ensure that the mitigation action plan is developed in an open manner involving neighborhood stakeholders and that it is consistent with City and County policies, objectives and is an accurate reflection of the values of the community. This MOU sets out the responsibilities of all parties. The MOU identifies the work to be performed by the planning team, the Cities and the County.

2. Responsibilities

- a. Ensure that the Grayson County Community Mitigation Planning Team includes representatives for neighborhood stakeholders groups, including all residents, neighborhood associations, community groups, property owners, institutions, businesses, schools, etc. Each participating city must provide at least one representative to the County team and provide active support, input and attendance at program meetings.
- b. Attend regular meetings of the planning team as coordinated by Grayson County.
- c. Assist Grayson County staff with identifying hazards and estimating potential losses from future hazard events. [Note: this relates to and requires an all-hazards approach not just flood hazards]
- d. Assist Grayson County in developing and prioritizing mitigation actions to address the identified risks.
- e. Assist Grayson County in coordinating public meetings to develop the plan.
- Identify the community resources available to support the planning effort.
- g. Assist with recruiting participants for planning meetings, including the development of a community-wide mailing list and distribution of meeting

- h. Gain the support of neighborhood stakeholders for the recommendations resulting from the planning process.
- i. Submit the proposed plan to all city departments for review and comment and work with Grayson County to incorporate the resulting comments into the proposed plan.
- j. After adoption, appoint members to a Coordinating Committee to monitor and work toward plan implementation.
- k. After adoption, publicize the plan to neighborhood interests and ensure new community members are aware of the plan and its contents.
- I. Subsequent to State of Texas and FEMA approval of the plan, assume responsibility for bringing the plan to life by ensuring it remains relevant: by monitoring progress, through regular maintenance and implementation projects.

- a. Assign a lead planning staff member to provide technical assistance and necessary data to the Grayson County Community Mitigation Planning Team.
- b. Schedule, coordinate and facilitate community meetings with the assistance of the planning team.
- c. Provide any necessary materials, handouts, etc., necessary for public planning meetings.
- d. Work with the planning team to collect and analyze data and develop goals and implementation strategies.
- e. Prepare, based on community input and team direction, the first draft of the plan and provide technical writing assistance for review, editing and formatting.
- f. Coordinate with stakeholders within the cities and the unincorporated areas of Grayson County during plan development.
- g. Submit the final plan to the State of Texas and provide follow up technical assistance to the Grayson County Community Mitigation Planning Team to cure any noted deficiencies subsequent to the review of the plan by the State of Texas.
- h. Upon approval by the State of Texas, submit the plan to FEMA and provide follow up technical assistance to the Grayson County Community Mitigation Planning Team to cure any noted deficiencies subsequent to the review of the plan by FEMA.
- i. Coordinate adoption and final approval process by all City Councils and the Commissioners Court of the approved FEMA plan.

- j. Submit final plan, with adoption documentation and approval signatures for all participating jurisdictions, to the State and FEMA and ensure plan is noted as complete and approved by both agencies.
- k. Prepare for and attend City Council/Commissioners Court/public meetings during plan consideration and plan adoption process.

| NAME OF ENTITY: | City of Pottsboro |
|---------------------|--|
| Signature: | Frank Budra |
| Printed Name: | FRANK Budra |
| Title: | MAyor |
| Date: | 12 - 3 - 08 |
| ENTITY REPRESENTA | TIVE FOR PLANNING TEAM: (required) |
| Name: | KEVIN M. FARLEY, City MANAger |
| ENTITY ALTERNATIVE | REPRESENTATIVE FOR PLANNING TEAM: (required) |
| Name: | Darren Vaden, Public Works Director |
| ENTITY ADDITIONAL F | REPRESENTATIVES: (optional) |
| Name: | BRETT ARTERBURN, Chief of Police |
| Name: | Donnie Glenn, FIRE Chief |
| Name: | |

Sherman

GRAYSON COUNTY COMMUNITY MITIGATION PLANNING TEAM MEMORANDUM OF UNDERSTANDING

1. Purpose

As part of the Grayson County Community Mitigation Planning Program, a Memorandum of Understanding ["MOU"] must be executed between Grayson County ["hereinafter referred to as "the County"] and each participating City of Grayson County ["hereinafter referred to as "the Cities)".] The Plan created as a result of this MOU will be presented to the County and all participating cities' governing bodies for approval and adoption.

When adopted, the Mitigation Action Plan will provide guidance to the participating Cities and the County. Adopted plans serve as guides only and do not include a specific commitment by the jurisdictions. All adopted plans should address land use, community facilities, and transportation networks. Priority projects will be considered by the local jurisdictions for local funding and as a basis for requests for grants from the State and Federal government.

The intent of this MOU is to ensure that the mitigation action plan is developed in an open manner involving neighborhood stakeholders and that it is consistent with City and County policies, objectives and is an accurate reflection of the values of the community. This MOU sets out the responsibilities of all parties. The MOU identifies the work to be performed by the planning team, the Cities and the County.

2. Responsibilities

- a. Ensure that the Grayson County Community Mitigation Planning Team includes representatives for neighborhood stakeholders groups, including all residents, neighborhood associations, community groups, property owners, institutions, businesses, schools, etc. Each participating city must provide at least one representative to the County team and provide active support, input and attendance at program meetings.
- b. Attend regular meetings of the planning team as coordinated by Grayson County.
- c. Assist Grayson County staff with identifying hazards and estimating potential losses from future hazard events. [Note: this relates to and requires an all-hazards approach not just flood hazards]
- d. Assist Grayson County in developing and prioritizing mitigation actions to address the identified risks.
- e. Assist Grayson County in coordinating public meetings to develop the plan.
- f. Identify the community resources available to support the planning effort.
- g. Assist with recruiting participants for planning meetings, including the development of a community-wide mailing list and distribution of meeting

- h. Gain the support of neighborhood stakeholders for the recommendations resulting from the planning process.
- i. Submit the proposed plan to all city departments for review and comment and work with Grayson County to incorporate the resulting comments into the proposed plan.
- j. After adoption, appoint members to a Coordinating Committee to monitor and work toward plan implementation.
- k. After adoption, publicize the plan to neighborhood interests and ensure new community members are aware of the plan and its contents.
- 1. Subsequent to State of Texas and FEMA approval of the plan, assume responsibility for bringing the plan to life by ensuring it remains relevant: by monitoring progress, through regular maintenance and implementation projects.

- a. Assign a lead planning staff member to provide technical assistance and necessary data to the Grayson County Community Mitigation Planning Team.
- b. Schedule, coordinate and facilitate community meetings with the assistance of the planning team.
- c. Provide any necessary materials, handouts, etc., necessary for public planning meetings.
- d. Work with the planning team to collect and analyze data and develop goals and implementation strategies.
- e. Prepare, based on community input and team direction, the first draft of the plan and provide technical writing assistance for review, editing and formatting.
- f. Coordinate with stakeholders within the cities and the unincorporated areas of Grayson County during plan development.
- g. Submit the final plan to the State of Texas and provide follow up technical assistance to the Grayson County Community Mitigation Planning Team to cure any noted deficiencies subsequent to the review of the plan by the State of Texas.
- h. Upon approval by the State of Texas, submit the plan to FEMA and provide follow up technical assistance to the Grayson County Community Mitigation Planning Team to cure any noted deficiencies subsequent to the review of the plan by FEMA.
- i. Coordinate adoption and final approval process by all City Councils and the Commissioners Court of the approved FEMA plan.

- j. Submit final plan, with adoption documentation and approval signatures for all participating jurisdictions, to the State and FEMA and ensure plan is noted as complete and approved by both agencies.
- k. Prepare for and attend City Council/Commissioners Court/public meetings during plan consideration and plan adoption process.

| NAME OF ENTITY: | City of Sherman |
|---------------------|--|
| Signature: | |
| Printed Name: | George Olson |
| Title: | City Manager |
| Date: | 2-2-09 |
| ENTITY REPRESENTA | TIVE FOR PLANNING TEAM: (required) |
| Name: | Theresa Caudle |
| ENTITY ALTERNATIVE | REPRESENTATIVE FOR PLANNING TEAM: (required) |
| Name: | Gregg Loyd |
| ENTITY ADDITIONAL F | REPRESENTATIVES: (optional) |
| Name: | |
| Name: | |
| Name: | |

Southmayd

GRAYSON COUNTY COMMUNITY MITIGATION PLANNING TEAM MEMORANDUM OF UNDERSTANDING

1. Purpose

As part of the Grayson County Community Mitigation Planning Program, a Memorandum of Understanding ["MOU"] must be executed between Grayson County ["hereinafter referred to as "the County"] and each participating City of Grayson County ["hereinafter referred to as "the Cities)".] The Plan created as a result of this MOU will be presented to the County and all participating cities' governing bodies for approval and adoption.

When adopted, the Mitigation Action Plan will provide guidance to the participating Cities and the County. Adopted plans serve as guides only and do not include a specific commitment by the jurisdictions. All adopted plans should address land use, community facilities, and transportation networks. Priority projects will be considered by the local jurisdictions for local funding and as a basis for requests for grants from the State and Federal government.

The intent of this MOU is to ensure that the mitigation action plan is developed in an open manner involving neighborhood stakeholders and that it is consistent with City and County policies, objectives and is an accurate reflection of the values of the community. This MOU sets out the responsibilities of all parties. The MOU identifies the work to be performed by the planning team, the Cities and the County.

2. Responsibilities

- a. Ensure that the Grayson County Community Mitigation Planning Team includes representatives for neighborhood stakeholders groups, including all residents, neighborhood associations, community groups, property owners, institutions, businesses, schools, etc. Each participating city must provide at least one representative to the County team and provide active support, input and attendance at program meetings.
- b. Attend regular meetings of the planning team as coordinated by Grayson County.
- c. Assist Grayson County staff with identifying hazards and estimating potential losses from future hazard events. [Note: this relates to and requires an all-hazards approach not just flood hazards]
- d. Assist Grayson County in developing and prioritizing mitigation actions to address the identified risks.
- e. Assist Grayson County in coordinating public meetings to develop the plan.
- f. Identify the community resources available to support the planning effort.
- g. Assist with recruiting participants for planning meetings, including the development of a community-wide mailing list and distribution of meeting

- h. Gain the support of neighborhood stakeholders for the recommendations resulting from the planning process.
- i. Submit the proposed plan to all city departments for review and comment and work with Grayson County to incorporate the resulting comments into the proposed plan.
- j. After adoption, appoint members to a Coordinating Committee to monitor and work toward plan implementation.
- k. After adoption, publicize the plan to neighborhood interests and ensure new community members are aware of the plan and its contents.
- l. Subsequent to State of Texas and FEMA approval of the plan, assume responsibility for bringing the plan to life by ensuring it remains relevant: by monitoring progress, through regular maintenance and implementation projects.

- a. Assign a lead planning staff member to provide technical assistance and necessary data to the Grayson County Community Mitigation Planning Team.
- b. Schedule, coordinate and facilitate community meetings with the assistance of the planning team.
- c. Provide any necessary materials, handouts, etc., necessary for public planning meetings.
- d. Work with the planning team to collect and analyze data and develop goals and implementation strategies.
- e. Prepare, based on community input and team direction, the first draft of the plan and provide technical writing assistance for review, editing and formatting.
- f. Coordinate with stakeholders within the cities and the unincorporated areas of Grayson County during plan development.
- g. Submit the final plan to the State of Texas and provide follow up technical assistance to the Grayson County Community Mitigation Planning Team to cure any noted deficiencies subsequent to the review of the plan by the State of Texas.
- h. Upon approval by the State of Texas, submit the plan to FEMA and provide follow up technical assistance to the Grayson County Community Mitigation Planning Team to cure any noted deficiencies subsequent to the review of the plan by FEMA.
- i. Coordinate adoption and final approval process by all City Councils and the Commissioners Court of the approved FEMA plan.

- j. Submit final plan, with adoption documentation and approval signatures for all participating jurisdictions, to the State and FEMA and ensure plan is noted as complete and approved by both agencies.
- k. Prepare for and attend City Council/Commissioners Court/public meetings during plan consideration and plan adoption process.

| City of South maya |
|--|
| Daniel F. Pyre |
| Daniel F Pepe |
| Mayor |
| 12-11-08 |
| ATIVE FOR PLANNING TEAM: (required) |
| Police CHIEF |
| E REPRESENTATIVE FOR PLANNING TEAM: (required) |
| Fire CHIEF |
| REPRESENTATIVES: (optional) |
| City Secretary |
| Mayor Pro Tem |
| Mayor |
| |

Lioga

GRAYSON COUNTY COMMUNITY MITIGATION PLANNING TEAM MEMORANDUM OF UNDERSTANDING

1. Purpose

As part of the Grayson County Community Mitigation Planning Program, a Memorandum of Understanding ["MOU"] must be executed between Grayson County ["hereinafter referred to as "the County"] and each participating City of Grayson County ["hereinafter referred to as "the Cities)".] The Plan created as a result of this MOU will be presented to the County and all participating cities' governing bodies for approval and adoption.

When adopted, the Mitigation Action Plan will provide guidance to the participating Cities and the County. Adopted plans serve as guides only and do not include a specific commitment by the jurisdictions. All adopted plans should address land use, community facilities, and transportation networks. Priority projects will be considered by the local jurisdictions for local funding and as a basis for requests for grants from the State and Federal government.

The intent of this MOU is to ensure that the mitigation action plan is developed in an open manner involving neighborhood stakeholders and that it is consistent with City and County policies, objectives and is an accurate reflection of the values of the community. This MOU sets out the responsibilities of all parties. The MOU identifies the work to be performed by the planning team, the Cities and the County.

2. Responsibilities

- a. Ensure that the Grayson County Community Mitigation Planning Team includes representatives for neighborhood stakeholders groups, including all residents, neighborhood associations, community groups, property owners, institutions, businesses, schools, etc. Each participating city must provide at least one representative to the County team and provide active support, input and attendance at program meetings.
- b. Attend regular meetings of the planning team as coordinated by Grayson County.
- c. Assist Grayson County staff with identifying hazards and estimating potential losses from future hazard events. [Note: this relates to and requires an all-hazards approach not just flood hazards]
- d. Assist Grayson County in developing and prioritizing mitigation actions to address the identified risks.
- e. Assist Grayson County in coordinating public meetings to develop the plan.
- f. Identify the community resources available to support the planning effort.
- g. Assist with recruiting participants for planning meetings, including the development of a community-wide mailing list and distribution of meeting

- h. Gain the support of neighborhood stakeholders for the recommendations resulting from the planning process.
- i. Submit the proposed plan to all city departments for review and comment and work with Grayson County to incorporate the resulting comments into the proposed plan.
- j. After adoption, appoint members to a Coordinating Committee to monitor and work toward plan implementation.
- k. After adoption, publicize the plan to neighborhood interests and ensure new community members are aware of the plan and its contents.
- I. Subsequent to State of Texas and FEMA approval of the plan, assume responsibility for bringing the plan to life by ensuring it remains relevant: by monitoring progress, through regular maintenance and implementation projects.

- a. Assign a lead planning staff member to provide technical assistance and necessary data to the Grayson County Community Mitigation Planning Team.
- b. Schedule, coordinate and facilitate community meetings with the assistance of the planning team.
- c. Provide any necessary materials, handouts, etc., necessary for public planning meetings.
- d. Work with the planning team to collect and analyze data and develop goals and implementation strategies.
- e. Prepare, based on community input and team direction, the first draft of the plan and provide technical writing assistance for review, editing and formatting.
- f. Coordinate with stakeholders within the cities and the unincorporated areas of Grayson County during plan development.
- g. Submit the final plan to the State of Texas and provide follow up technical assistance to the Grayson County Community Mitigation Planning Team to cure any noted deficiencies subsequent to the review of the plan by the State of Texas.
- h. Upon approval by the State of Texas, submit the plan to FEMA and provide follow up technical assistance to the Grayson County Community Mitigation Planning Team to cure any noted deficiencies subsequent to the review of the plan by FEMA.
- i. Coordinate adoption and final approval process by all City Councils and the Commissioners Court of the approved FEMA plan.

- j. Submit final plan, with adoption documentation and approval signatures for all participating jurisdictions, to the State and FEMA and ensure plan is noted as complete and approved by both agencies.
- k. Prepare for and attend City Council/Commissioners Court/public meetings during plan consideration and plan adoption process.

| NAME OF ENTITY: | CITY OF TIOGR |
|---------------------|--|
| Signature: | Staly Rup |
| Printed Name: | Stanley Kemp |
| Title: | Meyor |
| Date: | 1-12-09 |
| ENTITY REPRESENTA | TIVE FOR PLANNING TEAM: (required) |
| Name: | Paul Rodarmar |
| ENTITY ALTERNATIVE | REPRESENTATIVE FOR PLANNING TEAM: (required) |
| Name: | Dick Rodgers |
| ENTITY ADDITIONAL F | REPRESENTATIVES: (optional) |
| Name: | |
| Name: | |
| Name: | |

NAME OF CUTITY

Som Bean

RECEIVED

JAN 3 0 2009

COUNTY JUBGES OFFICE

GRAYSON COUNTY COMMUNITY MITIGATION PLANNING TEAM MEMORANDUM OF UNDERSTANDING

Purpose

As part of the Grayson County Community Mitigation Planning Program, a Memorandum of Understanding ["MOU"] must be executed between Grayson County ["hereinafter referred to as "the County"] and each participating City of Grayson County ["hereinafter referred to as "the Cities)".] The Plan created as a result of this MOU will be presented to the County and all participating cities' governing bodies for approval and adoption.

When adopted, the Mitigation Action Plan will provide guidance to the participating Cities and the County. Adopted plans serve as guides only and do not include a specific commitment by the jurisdictions. All adopted plans should address land use, community facilities, and transportation networks. Priority projects will be considered by the local jurisdictions for local funding and as a basis for requests for grants from the State and Federal government.

The intent of this MOU is to ensure that the mitigation action plan is developed in an open manner involving neighborhood stakeholders and that it is consistent with City and County policies, objectives and is an accurate reflection of the values of the community. This MOU sets out the responsibilities of all parties. The MOU identifies the work to be performed by the planning team, the Cities and the County.

Responsibilities

- a. Ensure that the Grayson County Community Mitigation Planning Team includes representatives for neighborhood stakeholders groups, including all residents, neighborhood associations, community groups, property owners, institutions, businesses, schools, etc. Each participating city must provide at least one representative to the County team and provide active support, input and attendance at program meetings.
- b. Attend regular meetings of the planning team as coordinated by Grayson County.
- c. Assist Grayson County staff with identifying hazards and estimating potential losses from future hazard events. [Note: this relates to and requires an all-hazards approach not just flood hazards]
- d. Assist Grayson County in developing and prioritizing mitigation actions to address the identified risks.
- e. Assist Grayson County in coordinating public meetings to develop the plan.
- f. Identify the community resources available to support the planning effort.
- g. Assist with recruiting participants for planning meetings, including the development of a community-wide mailing list and distribution of meeting

- h. Gain the support of neighborhood stakeholders for the recommendations resulting from the planning process.
- i. Submit the proposed plan to all city departments for review and comment and work with Grayson County to incorporate the resulting comments into the proposed plan.
- j. After adoption, appoint members to a Coordinating Committee to monitor and work toward plan implementation.
- k. After adoption, publicize the plan to neighborhood interests and ensure new community members are aware of the plan and its contents.
- I. Subsequent to State of Texas and FEMA approval of the plan, assume responsibility for bringing the plan to life by ensuring it remains relevant: by monitoring progress, through regular maintenance and implementation projects.

- a. Assign a lead planning staff member to provide technical assistance and necessary data to the Grayson County Community Mitigation Planning Team.
- b. Schedule, coordinate and facilitate community meetings with the assistance of the planning team.
- c. Provide any necessary materials, handouts, etc., necessary for public planning meetings.
- d. Work with the planning team to collect and analyze data and develop goals and implementation strategies.
- e. Prepare, based on community input and team direction, the first draft of the plan and provide technical writing assistance for review, editing and formatting.
- f. Coordinate with stakeholders within the cities and the unincorporated areas of Grayson County during plan development.
- g. Submit the final plan to the State of Texas and provide follow up technical assistance to the Grayson County Community Mitigation Planning Team to cure any noted deficiencies subsequent to the review of the plan by the State of Texas.
- h. Upon approval by the State of Texas, submit the plan to FEMA and provide follow up technical assistance to the Grayson County Community Mitigation Planning Team to cure any noted deficiencies subsequent to the review of the plan by FEMA.
- i. Coordinate adoption and final approval process by all City Councils and the Commissioners Court of the approved FEMA plan.

- j. Submit final plan, with adoption documentation and approval signatures for all participating jurisdictions, to the State and FEMA and ensure plan is noted as complete and approved by both agencies.
- k. Prepare for and attend City Council/Commissioners Court/public meetings during plan consideration and plan adoption process.

| NAME OF ENTITY: | CIPY OF DIGIT BEAN |
|-------------------|---|
| Signature: | Muy 6. Espenia |
| Printed Name: | SHERRY E. HOWARD |
| Title: | MAYOR |
| Date: | 1-16-09 |
| | |
| ENTITY REPRESENT | TATIVE FOR PLANNING TEAM: (required) |
| Name: | SHERRY E. HOWARD |
| ENTITY ALTERNATIV | VE REPRESENTATIVE FOR PLANNING TEAM: (required) |
| Name: | CATHY PUBA |
| ENTITY ADDITIONAL | REPRESENTATIVES: (optional) |
| Name: | |
| Name: | |
| Name: | |
| | |

Van alstyne

GRAYSON COUNTY COMMUNITY MITIGATION PLANNING TEAM MEMORANDUM OF UNDERSTANDING

1. Purpose

As part of the Grayson County Community Mitigation Planning Program, a Memorandum of Understanding ["MOU"] must be executed between Grayson County ["hereinafter referred to as "the County"] and each participating City of Grayson County ["hereinafter referred to as "the Cities)".] The Plan created as a result of this MOU will be presented to the County and all participating cities' governing bodies for approval and adoption.

When adopted, the Mitigation Action Plan will provide guidance to the participating Cities and the County. Adopted plans serve as guides only and do not include a specific commitment by the jurisdictions. All adopted plans should address land use, community facilities, and transportation networks. Priority projects will be considered by the local jurisdictions for local funding and as a basis for requests for grants from the State and Federal government.

The intent of this MOU is to ensure that the mitigation action plan is developed in an open manner involving neighborhood stakeholders and that it is consistent with City and County policies, objectives and is an accurate reflection of the values of the community. This MOU sets out the responsibilities of all parties. The MOU identifies the work to be performed by the planning team, the Cities and the County.

2. Responsibilities

- a. Ensure that the Grayson County Community Mitigation Planning Team includes representatives for neighborhood stakeholders groups, including all residents, neighborhood associations, community groups, property owners, institutions, businesses, schools, etc. Each participating city must provide at least one representative to the County team and provide active support, input and attendance at program meetings.
- b. Attend regular meetings of the planning team as coordinated by Grayson County.
- c. Assist Grayson County staff with identifying hazards and estimating potential losses from future hazard events. [Note: this relates to and requires an all-hazards approach not just flood hazards]
- d. Assist Grayson County in developing and prioritizing mitigation actions to address the identified risks.
- e. Assist Grayson County in coordinating public meetings to develop the plan.
- f. Identify the community resources available to support the planning effort.
- g. Assist with recruiting participants for planning meetings, including the development of a community-wide mailing list and distribution of meeting

- h. Gain the support of neighborhood stakeholders for the recommendations resulting from the planning process.
- i. Submit the proposed plan to all city departments for review and comment and work with Grayson County to incorporate the resulting comments into the proposed plan.
- j. After adoption, appoint members to a Coordinating Committee to monitor and work toward plan implementation.
- k. After adoption, publicize the plan to neighborhood interests and ensure new community members are aware of the plan and its contents.
- 1. Subsequent to State of Texas and FEMA approval of the plan, assume responsibility for bringing the plan to life by ensuring it remains relevant: by monitoring progress, through regular maintenance and implementation projects.

Grayson County's Responsibilities

28 °

- a. Assign a lead planning staff member to provide technical assistance and necessary data to the Grayson County Community Mitigation Planning Team.
- b. Schedule, coordinate and facilitate community meetings with the assistance of the planning team.
- c. Provide any necessary materials, handouts, etc., necessary for public planning meetings.
- d. Work with the planning team to collect and analyze data and develop goals and implementation strategies.
- e. Prepare, based on community input and team direction, the first draft of the plan and provide technical writing assistance for review, editing and formatting.
- f. Coordinate with stakeholders within the cities and the unincorporated areas of Grayson County during plan development.
- g. Submit the final plan to the State of Texas and provide follow up technical assistance to the Grayson County Community Mitigation Planning Team to cure any noted deficiencies subsequent to the review of the plan by the State of Texas.
- h. Upon approval by the State of Texas, submit the plan to FEMA and provide follow up technical assistance to the Grayson County Community Mitigation Planning Team to cure any noted deficiencies subsequent to the review of the plan by FEMA.
- i. Coordinate adoption and final approval process by all City Councils and the Commissioners Court of the approved FEMA plan.

- j. Submit final plan, with adoption documentation and approval signatures for all participating jurisdictions, to the State and FEMA and ensure plan is noted as complete and approved by both agencies.
- k. Prepare for and attend City Council/Commissioners Court/public meetings during plan consideration and plan adoption process.

| NAME OF ENTITY: | City of Nan Alstyne |
|-------------------|---|
| Signature: | J.M. Park |
| Printed Name: | J.m. Parker |
| Title: | Mayor |
| Date: | 12-10-08 |
| ENTITY REPRESEN | TATIVE FOR PLANNING TEAM: (required) |
| Name: | MIKE PARKER MAYOR |
| ENTITY ALTERNATI | VE REPRESENTATIVE FOR PLANNING TEAM: (required) |
| Name: | ROBERT SPINDLE DIR PUB SAFT- |
| ENTITY ADDITIONAL | L REPRESENTATIVES: (optional) |
| Name: | |
| Name: | |
| | |



RECEIVED

JAN 1 6 2009

COUNTY JUNGES OFFICE

GRAYSON COUNTY COMMUNITY MITIGATION PLANNING TEAM MEMORANDUM OF UNDERSTANDING

1. Purpose

As part of the Grayson County Community Mitigation Planning Program, a Memorandum of Understanding ["MOU"] must be executed between Grayson County ["hereinafter referred to as "the County"] and each participating City of Grayson County ["hereinafter referred to as "the Cities)".] The Plan created as a result of this MOU will be presented to the County and all participating cities' governing bodies for approval and adoption.

When adopted, the Mitigation Action Plan will provide guidance to the participating Cities and the County. Adopted plans serve as guides only and do not include a specific commitment by the jurisdictions. All adopted plans should address land use, community facilities, and transportation networks. Priority projects will be considered by the local jurisdictions for local funding and as a basis for requests for grants from the State and Federal government.

The intent of this MOU is to ensure that the mitigation action plan is developed in an open manner involving neighborhood stakeholders and that it is consistent with City and County policies, objectives and is an accurate reflection of the values of the community. This MOU sets out the responsibilities of all parties. The MOU identifies the work to be performed by the planning team, the Cities and the County.

2. Responsibilities

- a. Ensure that the Grayson County Community Mitigation Planning Team includes representatives for neighborhood stakeholders groups, including all residents, neighborhood associations, community groups, property owners, institutions, businesses, schools, etc. Each participating city must provide at least one representative to the County team and provide active support, input and attendance at program meetings.
- b. Attend regular meetings of the planning team as coordinated by Grayson County.
- c. Assist Grayson County staff with identifying hazards and estimating potential losses from future hazard events. [Note: this relates to and requires an all-hazards approach not just flood hazards]
- d. Assist Grayson County in developing and prioritizing mitigation actions to address the identified risks.
- e. Assist Grayson County in coordinating public meetings to develop the plan.
- f. Identify the community resources available to support the planning effort.
- g. Assist with recruiting participants for planning meetings, including the development of a community-wide mailing list and distribution of meeting

- h. Gain the support of neighborhood stakeholders for the recommendations resulting from the planning process.
- i. Submit the proposed plan to all city departments for review and comment and work with Grayson County to incorporate the resulting comments into the proposed plan.
- j. After adoption, appoint members to a Coordinating Committee to monitor and work toward plan implementation.
- k. After adoption, publicize the plan to neighborhood interests and ensure new community members are aware of the plan and its contents.
- I. Subsequent to State of Texas and FEMA approval of the plan, assume responsibility for bringing the plan to life by ensuring it remains relevant: by monitoring progress, through regular maintenance and implementation projects.

- a. Assign a lead planning staff member to provide technical assistance and necessary data to the Grayson County Community Mitigation Planning Team.
- b. Schedule, coordinate and facilitate community meetings with the assistance of the planning team.
- c. Provide any necessary materials, handouts, etc., necessary for public planning meetings.
- d. Work with the planning team to collect and analyze data and develop goals and implementation strategies.
- e. Prepare, based on community input and team direction, the first draft of the plan and provide technical writing assistance for review, editing and formatting.
- f. Coordinate with stakeholders within the cities and the unincorporated areas of Grayson County during plan development.
- g. Submit the final plan to the State of Texas and provide follow up technical assistance to the Grayson County Community Mitigation Planning Team to cure any noted deficiencies subsequent to the review of the plan by the State of Texas.
- h. Upon approval by the State of Texas, submit the plan to FEMA and provide follow up technical assistance to the Grayson County Community Mitigation Planning Team to cure any noted deficiencies subsequent to the review of the plan by FEMA.
- i. Coordinate adoption and final approval process by all City Councils and the Commissioners Court of the approved FEMA plan.

- j. Submit final plan, with adoption documentation and approval signatures for all participating jurisdictions, to the State and FEMA and ensure plan is noted as complete and approved by both agencies.
- k. Prepare for and attend City Council/Commissioners Court/public meetings during plan consideration and plan adoption process.

| NAME OF ENTITY: | City of Whiteatraro | / | |
|---|---------------------|-------------------------------|--|
| Signature: | -Mhh-/ | belch | |
| Printed Name: | W.D. Welch | | |
| Title: | Mayor | - | |
| Date: | /-/3- | 2009 | |
| | | | |
| ENTITY REPRESENTATIVE FOR PLANNING TEAM: (required) | | | |
| Name: | Michael Marter | mmarter@whitesborotexas.com | |
| ENTITY ALTERNATIV | E REPRESENTATIVE I | FOR PLANNING TEAM: (required) | |
| Name: | Jeff Patterson | patterson242@hotmail.com. | |
| ENTITY ADDITIONAL | REPRESENTATIVES: | (optional) | |
| Name: | | | |
| Name: | | | |
| Name: | | | |
| | | | |

Whitewright

GRAYSON COUNTY COMMUNITY MITIGATION PLANNING TEAM MEMORANDUM OF UNDERSTANDING

1. Purpose

As part of the Grayson County Community Mitigation Planning Program, a Memorandum of Understanding ["MOU"] must be executed between Grayson County ["hereinafter referred to as "the County"] and each participating City of Grayson County ["hereinafter referred to as "the Cities)".] The Plan created as a result of this MOU will be presented to the County and all participating cities' governing bodies for approval and adoption.

When adopted, the Mitigation Action Plan will provide guidance to the participating Cities and the County. Adopted plans serve as guides only and do not include a specific commitment by the jurisdictions. All adopted plans should address land use, community facilities, and transportation networks. Priority projects will be considered by the local jurisdictions for local funding and as a basis for requests for grants from the State and Federal government.

The intent of this MOU is to ensure that the mitigation action plan is developed in an open manner involving neighborhood stakeholders and that it is consistent with City and County policies, objectives and is an accurate reflection of the values of the community. This MOU sets out the responsibilities of all parties. The MOU identifies the work to be performed by the planning team, the Cities and the County.

2. Responsibilities

- a. Ensure that the Grayson County Community Mitigation Planning Team includes representatives for neighborhood stakeholders groups, including all residents, neighborhood associations, community groups, property owners, institutions, businesses, schools, etc. Each participating city must provide at least one representative to the County team and provide active support, input and attendance at program meetings.
- b. Attend regular meetings of the planning team as coordinated by Grayson County.
- c. Assist Grayson County staff with identifying hazards and estimating potential losses from future hazard events. [Note: this relates to and requires an all-hazards approach not just flood hazards]
- d. Assist Grayson County in developing and prioritizing mitigation actions to address the identified risks.
- e. Assist Grayson County in coordinating public meetings to develop the plan.
- f. Identify the community resources available to support the planning effort.
- g. Assist with recruiting participants for planning meetings, including the development of a community-wide mailing list and distribution of meeting

- h. Gain the support of neighborhood stakeholders for the recommendations resulting from the planning process.
- i. Submit the proposed plan to all city departments for review and comment and work with Grayson County to incorporate the resulting comments into the proposed plan.
- j. After adoption, appoint members to a Coordinating Committee to monitor and work toward plan implementation.
- k. After adoption, publicize the plan to neighborhood interests and ensure new community members are aware of the plan and its contents.
- I. Subsequent to State of Texas and FEMA approval of the plan, assume responsibility for bringing the plan to life by ensuring it remains relevant: by monitoring progress, through regular maintenance and implementation projects.

- a. Assign a lead planning staff member to provide technical assistance and necessary data to the Grayson County Community Mitigation Planning Team.
- b. Schedule, coordinate and facilitate community meetings with the assistance of the planning team.
- c. Provide any necessary materials, handouts, etc., necessary for public planning meetings.
- d. Work with the planning team to collect and analyze data and develop goals and implementation strategies.
- e. Prepare, based on community input and team direction, the first draft of the plan and provide technical writing assistance for review, editing and formatting.
- f. Coordinate with stakeholders within the cities and the unincorporated areas of Grayson County during plan development.
- g. Submit the final plan to the State of Texas and provide follow up technical assistance to the Grayson County Community Mitigation Planning Team to cure any noted deficiencies subsequent to the review of the plan by the State of Texas.
- h. Upon approval by the State of Texas, submit the plan to FEMA and provide follow up technical assistance to the Grayson County Community Mitigation Planning Team to cure any noted deficiencies subsequent to the review of the plan by FEMA.
- i. Coordinate adoption and final approval process by all City Councils and the Commissioners Court of the approved FEMA plan.



tally."

The men and women who were caught described their jobs as prestigious and well paid for the small border towns where they grew up. An entrylevel CBP officer earns \$37,000 a year in Laredo, and within a

4101 Wesley St. Greenville, Texas 75401 www.drjackthomas.com



PUBLIC NOTICE

Two separate workshop opportunities for the Grayson County Community Mitigation Action Team and the public will be offered at the:

Grayson County Courthouse 100 W. Houston Second Floor Assembly Room Sherman, Texas

on Thursday, August 13, 2009. Both workshops will be identical, one held at 9:00 AM and the other at 5:00 PM to provide ample opportunity for public input and comment on the development of mitigation action strategies to reduce the impact of disaster on the people and property in Grayson County.

This is one of the steps necessary to develop the Grayson County Hazard Mitigation Action Plan. The Planning Committee working in the development of this plan includes representatives of Grayson County and incorporated communities within the county.

Upon completion, the Grayson County Hazard Mitigation Action Plan will be adopted by the participating jurisdictions and submitted to the Governor's Division of Emergency Management and FEMA for approval. State and federal approval of the plan will allow the participating jurisdictions to receive state and federal hazard mitigation funding to assist communities with implementing local hazard mitigation projects.

This meeting will be open to the public and additional information may be obtained by contacting:

Sarah E. Somers County Emergency Management Coordinator Grayson County, 100 W. Houston, Sherman, TX 75090 Office 903.813.4217 Fax 903.893.5207 Email somerss@co.grayson.tx.us

into two ent hires y quickly, the jobs the law, who have ncy for a fore suc-S. n cartels'

ta shows

neaper to ral thouw a load ; by than the ship-Stewart ce presielligence 1a recent are sim-



LIFE

ty

80111 com

orsed ms

have

PUBLIC NOTICE

A meeting of the Grayson County Community Mitigation Action Team will be held at the Grayson County Courthouse, 100 W. Houston, Second Floor Assembly Room, Sherman, Texas, on **July 16, 2009 at 9:00 AM**, for the purpose of sharing the preliminary results of the risks posed by different natural hazards (tornadoes, flooding, severe winter weather and other disasters) to people and property in Grayson County.

This is one of the steps necessary to develop the Grayson County Hazard Mitigation Action Plan. The Planning Committee working in the development of this plan includes representatives of Grayson County and incorporated communities within the county. During the coming months, the Committee will be proposing mitigation actions to reduce the potential damage that may be caused by natural events most severely affecting our community.

Upon completion, the Grayson County Hazard Mitigation Action Plan will be adopted by the participating jurisdictions and submitted to the Governor's Division of Emergency Management and FEMA for approval. State and federal approval of the plan will allow the participating jurisdictions to receive state and federal hazard mitigation funding to assist communities with implementing local hazard mitigation projects.

This meeting will be open to the public and additional information may be obtained by contacting:

Sarah E. Somers

t,

s e it e il e

p y

1-

n

.e .d

f

County Emergency Management Coordinator

Grayson County, 100 W. Houston, Sherman, TX 75090

Office 903.813.4217

Fax 903.893.5207

Email somerss@co.grayson.tx.us

<<Back



NORTH TEXAS & SOUTHEASTERN OKLAHOMA

Grayson County Works on a Disaster Plan



Grayson County is another step closer to finalizing plans to prevent disaster damage in the area. Thursday, representatives of the 16 cities in the county held a meeting to go over the risks associated with the different natural disasters. Deeda Payton was at that meeting.

Since the flood of 2007, Grayson County has been working on a plan, a mitigation action plan, to protect the community, property and people from natural disasters. And, the county has seen it's fair share of disasters from tornadoes to ice storms. But, Emergency Management Director, Sarah Somers, says it has never had a formal plan before, just a few preventative measures here and there. "We look at when our utility providers come in and trim our trees to make sure we don't have tree limbs over power lines that if there is an ice storm we can have power outages because the tree limb falls down that's a mitigation action."

The county is not eligible for certain federal assistance money until a mitigation plan is approved by FEMA. "For instance, when Texas had a presidential declaration for Hurricane Ike approximately \$384 million was made available to jurisdictions in state of Texas to work on mitigation projects and we simply weren't eligible because this plan wasn't done and that's why we're in a big hurry to finish it."

Somers says it continues to be a detail-oriented and time-intensive task that requires the input of every community in the county which is why they had a public meeting to go over a recent survey of the risks posed with each disaster. "What kinds of hazards...ice storms, floods...all of those things that hit us and what is our actual capability right now, today without doing anything to respond to them."

Somers says they hope to have their plan approved by FEMA by early 2010.

Emergency management does need the public's help. If anyone has information about historical occurances of disasters dating all the way back to the 18-hundreds to call her at 903-813-4217 so they can add to their records.

Deeda Payton, KTEN News.



All content © Copyright 2000-2006, WorldNow and KTEN. All Rights Reserved. For more information on this site, please read our Privacy Policy and Terms of Service.









Updated: 6:57 PM Jul 16, 2009

Grayson Co. Emergency Management hold public meeting on mitigation plan

GRAYSON COUNTY, TX -- We have experienced tornadoes and flooding in the area over the past few years. Now Grayson County is working toward a plan that would reduce the amount of potential damage those natural disasters cause. Rashi Vats has details on the plan and how it could save you money.

Posted: 6:39 PM Jul 16, 2009

Reporter: Rashi Vats

Email Address: rashi.vats@kxii.com

GRAYSON COUNTY, TX -- We have experienced tornadoes and flooding in the area over the past few years. Now Grayson County is working toward a plan that would reduce the amount of potential damage those natural disasters cause. Rashi Vats has details on the plan and how it could save you money.

The floods in the summer of 2007 flooded much of the area, closing down stores and destroying homes. But Grayson County wasn't able to get millions of dollars in federal grant money because they didn't have a mitigation plan because they had never had the funds to create one.

"You do mitigation planning because it is the foundation of keeping a community safe, but there is \Box a bonus at the end of this particular planning project," Grayson County Emergency Management coordinator Sarah Somers says.

That bonus is that the county will become eligible to apply for grant money from FEMA when a natural disaster occurs.

The plan is a plan of action.

"It is very important to me that people understand that they can increase the level of safety in their individual households and that is where it has to start. That is why this was a public meeting today," Somers said Thursday.

Brenda Gasperish has helped cities and counties in Texas develop a mitigation plan. She's seen it help firsthand by getting money for individuals to help repair their homes.

"To be prepared for these disasters, it saves lives and reduces property damage," Gaperish says.

Federal money would be used to buy storm shelters in the county, build safe rooms for homes, and

fund flood control projects.

"The better people are prepared, the more they have thought through all of those what if questions, the better they respond. We play like we practice."

Grayson County is scheduled to submit their plan to FEMA in 2010, which is when FEMA is supposed to review the plans and then approve or disapprove the county from possibly receiving federal grant money.

Find this article at:

http://www.kxii.com/home/headlines/50978927.html

Check the box to include the list of links referenced in the article.

Copyright © 2002-2008 - Gray Television Group, Inc.

<<Back



Grayson County Works on a Disaster Plan



Grayson County is another step closer to finalizing plans to prevent disaster damage in the area. Thursday, representatives of the 16 cities in the county held a meeting to go over the risks associated with the different natural disasters. Deeda Payton was at that meeting.

Since the flood of 2007, Grayson County has been working on a plan, a mitigation action plan, to protect the community, property and people from natural disasters. And, the county has seen it's fair share of disasters from tornadoes to ice storms. But, Emergency Management Director, Sarah Somers, says it has never had a formal plan before, just a few preventative measures here and there. "We look at when our utility providers come in and trim our trees to make sure we don't have tree limbs over power lines that if there is an ice storm we can have power outages because the tree limb falls down that's a mitigation action."

The county is not eligible for certain federal assistance money until a mitigation plan is approved by FEMA. "For instance, when Texas had a presidential declaration for Hurricane Ike approximately \$384 million was made available to jurisdictions in state of Texas to work on mitigation projects and we simply weren't eligible because this plan wasn't done and that's why we're in a big hurry to finish it."

Somers says it continues to be a detail-oriented and time-intensive task that requires the input of every community in the county which is why they had a public meeting to go over a recent survey of the risks posed with each disaster. "What kinds of hazards...ice storms, floods...all of those things that hit us and what is our actual capability right now, today without doing anything to respond to them."

Somers says they hope to have their plan approved by FEMA by early 2010.

Emergency management does need the public's help. If anyone has information about historical occurances of disasters dating all the way back to the 18-hundreds to call her at 903-813-4217 so they can add to their records.

Deeda Payton, KTEN News.



All content © Copyright 2000-2006, WorldNow and KTEN. All Rights Reserved. For more information on this site, please read our Privacy Policy and Terms of Service.





Grayson Co. Emergency Management hold public meeting on mitigation plan


Posted: 6:39 PM Jul 16, 2009

Last Updated: 6:57 PM Jul 16, 2009

Reporter: Rashi Vats

Email Address: rashi.vats@kxii.com

Click to play video



GRAYSON COUNTY, TX -- We have experienced tornadoes and flooding in the area over the past few years. Now Grayson County is working toward a plan that would reduce the amount of potential damage those natural disasters cause. Rashi Vats has details on the plan and how it could save you money.

The floods in the summer of 2007 flooded much of the area, closing down stores and destroying homes. But Grayson County wasn't able to get millions of dollars in federal grant money because they didn't have a mitigation plan because they had never had the funds to create one.

"You do mitigation planning because it is the foundation of keeping a community safe, but there is a bonus at the end of this particular planning project," Grayson County Emergency Management coordinator Sarah Somers says.

That bonus is that the county will become eligible to apply for grant money from FEMA when a natural disaster occurs.

The plan is a plan of action.

"It is very important to me that people understand that they can increase the level of safety in their individual households and that is where it has to start. That is why this was a public meeting today," Somers said Thursday.

Brenda Gasperish has helped cities and counties in Texas develop a mitigation plan. She's seen it help firsthand by getting money for individuals to help repair their homes.

"To be prepared for these disasters, it saves lives and reduces property damage," Gaperish says.

Federal money would be used to buy storm shelters in the county, build safe rooms for homes, and fund flood control projects.

"The better people are prepared, the more they have thought through all of those what if questions, the better they respond. We play like we practice."

Grayson County is scheduled to submit their plan to FEMA in 2010, which is when FEMA is supposed to review the plans and then approve or disapprove the county from possibly receiving federal grant money.

Find this article at:

http://www.kxii.com/home/headlines/50978927.html

Check the box to include the list of links referenced in the article.

Copyright © 2002-2008 - Gray Television Group, Inc.



PUBLIC NOTICE

Two separate workshop opportunities for the Grayson County Community Mitigation Action Team and the public will be offered at the:

Grayson County Courthouse 100 W. Houston Second Floor Assembly Room Sherman, Texas

on Thursday, August 13, 2009. Both workshops will be identical, one held at 9:00 AM and the other at 5:00 PM to provide ample opportunity for public input and comment on the development of mitigation action strategies to reduce the impact of disaster on the people and property in Grayson County.

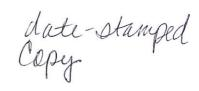
This is one of the steps necessary to develop the Grayson County Hazard Mitigation Action Plan. The Planning Committee working in the development of this plan includes representatives of Grayson County and incorporated communities within the county.

Upon completion, the Grayson County Hazard Mitigation Action Plan will be adopted by the participating jurisdictions and submitted to the Governor's Division of Emergency Management and FEMA for approval. State and federal approval of the plan will allow the participating jurisdictions to receive state and federal hazard mitigation funding to assist communities with implementing local hazard mitigation projects.

This meeting will be open to the public and additional information may be obtained by contacting:

Sarah E. Somers
County Emergency Management Coordinator
Grayson County, 100 W. Houston, Sherman, TX 75090
Office 903.813.4217
Fax 903.893.5207
Email somerss@co.grayson.tx.us





PUBLIC NOTICE

A public meeting of the Grayson County Community Mitigation Action Planning Team will be held on

Thursday, November 18, 2010, at 9:00 AM

at the:

Grayson County Courthouse 100 W. Houston Second Floor Assembly Room Sherman, Texas

for the purpose of reviewing the Grayson County Hazard Mitigation Action Plan which has been developed through the work of Grayson County Office of Emergency Management and the Team which includes representatives of Grayson County and all incorporated communities within the County. The Plan identifies the hazards, both man-made and natural, which threaten our community and mitigation actions to reduce the potential damage that may be caused by disasters such as tornados, floods, wildfire, extreme heat, etc.

The Plan is available for review at www.co.grayson.tx.us or at the address shown below.

Subsequent to the meeting, the Grayson County Hazard Mitigation Action Plan will be adopted by the participating jurisdictions and submitted to the Texas Division of Emergency Management and FEMA for approval. State and federal approval of the plan will allow the participating jurisdictions to receive state and federal hazard mitigation funding to assist communities with implementing local hazard mitigation projects.

All interested persons are invited to attend this Public meeting to discuss the Plan with Grayson County Office of Emergency Management personnel. Written and verbal comments from the public regarding the proposed Plan are requested at the public meeting.

This meeting will be open to the public and additional information may be obtained by contacting:

Sarah F Somers

County Emergency Management Coordinator

Grayson County, 100 W. Houston, Third Floor, Sherman, TX 75090

Office 903.813.4217

Fax 903.893.5207

Email somerss@co.grayson.tx.us

FILED FOR RECORD

ILMA BLACKSHEAR BUSH COUNTY CLERK GRAYSON COUNTY TY

Written comments may be submitted to the following address but must be postmarked on or before Monday, November 29, 2010, to be included in the records of the meeting. In addition, comments can be emailed to somerss@co.grayson.tx.us or faxed to 903-893-5207.

Persons requiring special communication or accommodation needs should contact Cindy Buck at 903-813-5210 at least two (2) working days prior to the public meeting. Because the public meeting will be conducted in English, any request for language interpreters or other special communication needs should also be made at least two (2) working days prior to the meeting. Grayson County will make all reasonable efforts to accommodate these needs.



PUBLIC NOTICE

A public meeting of the Grayson County Community Mitigation Action Planning Team will be held on

Thursday, November 18, 2010, at 9:00 AM

at the:

Grayson County Courthouse 100 W. Houston Second Floor Assembly Room Sherman, Texas

for the purpose of reviewing the Grayson County Hazard Mitigation Action Plan which has been developed through the work of Grayson County Office of the Emergency Management and the Team which includes representatives of Grayson County and all incorporated communities within the County. The Plan identifies the hazards, both manmade and natural, which threaten our community and mitigation actions to reduce the potential damage that may be caused by disasters such as tornados, floods, wildfire, extreme heat, etc.

The Plan is available for review at www.co.grayson.tx.us or at the address shown below.

Subsequent to the meeting, the Grayson County Hazard Mitigation Action Plan will be adopted by the participating jurisdictions and submitted to the Texas Division of Emergency Management and FEMA for approval. State and federal approval of the plan will allow the participating jurisdictions to receive state and federal hazard mitigation funding to assist communities with implementing local hazard mitigation projects.

This meeting will be open to the public and additional information may be obtained by contacting:

Sarah E. Somers
County Emergency Management Coordinator
Grayson County, 100 W. Houston, Sherman, TX 75090
Office 903.813.4217
Fax 903.893.5207
email somers@co.grayson.tx.us

Published in Herald Democrat 14 November 2010

Jacobal D

May 14, 2009 Meeting



100 W. Houston, Third Floor, Sherman, Texas 75090 Telephone: 903-813-4217 Facsimile: 903-893-5207

SIGN IN SHEET FOR: Community Mitigation Planning Team Meeting

Date: May 14, 2009 Location: Grayson County Courthouse, 2nd Floor, Assembly Room Page / of

| Name and Address (print) | Agency | Phone # | Email | Signature |
|-----------------------------|--------------|----------------|----------------------------|------------|
| | | | | |
| VAU PRICE | Grayin Couly | (903) 813-4258 | Priced @ Co. grapes TX. US | VarPrice |
| Vojce White | Topos Darika | 903.813.42.53 | jo-white @ Tomu, ed a | - Mar |
| Sawah Somers | | | V | |
| JULIUC DOINE 13 | GC. | 903-813-421 | 7 Somerss Ocograyon.tx | us prancel |
| Buchinosay | Troc | 903-814-9348 | blindsay@eerahlink | Bally |
| Toology Con Ma | | | | . /// |
| Treeze Caudle | U Hy as Warm | 1 903-852 7227 | Harracoci, shermonte | 6 1 Caleda |



100 W. Houston, Third Floor, Sherman, Texas 75090 Telephone: 903-813-4217 Facsimile: 903-893-5207

SIGN IN SHEET FOR: Community Mitigation Planning Team Meeting

Date: May 14, 2009 Location: Grayson County Courthouse, 2nd Floor, Assembly Room

Page 2 of 6

| Name and Address (print) | Agency | Phone # | Email | Signature |
|-----------------------------|----------------|--------------|---------------------------|-------------|
| Aza Jose | AECOM | 972.735 3053 | aiza.jose@aecon.com | C3.J. |
| BILLRAG | DENISON FIRE | 9034644427 | BRAYECI HOT DENSEN | EM |
| Goodpu WEGGR | Danison Fire | 903-461-4427 | GUAGER & C. 4 of Devilor | |
| Kevin M. FARley | Pottsboru | 9u3 786 2281 | Kfarky @ totalnet.us | Huntefule |
| JerryWhite | Grayson County | 903.813.4247 | Janhite Pcv. grayson. tx. | us Jun What |



100 W. Houston, Third Floor, Sherman, Texas 75090 Telephone: 903-813-4217 Facsimile: 903-893-5207

SIGN IN SHEET FOR: Community Mitigation Planning Team Meeting

Date: May 14, 2009 Location: Grayson County Courthouse, 2nd Floor, Assembly Room Page 3 of

| Name and Address (print) | Agency | Phone # | Email | Signature |
|-----------------------------|----------------------|--------------|--|------------|
| DON BURCHAM | 55 The Dept | 903-267-526 | 5 dburc 13 @ Veriezon | · OB |
| MARY BURGHA | 155NW (| 903-821-7110 | maryburch am Que | ing Not AB |
| WilmerKINSEY | GKAYSON CTY | | WENDOW 10 SOUZON NOT | 0 |
| DANIEL F. PEPE | City of SOUTHWAYD | 903 818-1736 | MAYOR SOUTHWAYDIX @ GRAYSON CABLE, COM | Di Al Pere |
| John, WALD | ip GIAYSON | 6 903 | 8/34327 | All S |
| | / | | | |



100 W. Houston, Third Floor, Sherman, Texas 75090 Telephone: 903-813-4217 Facsimile: 903-893-5207

SIGN IN SHEET FOR: Community Mitigation Planning Team Meeting

Date: May 14, 2009 Location: Grayson County Courthouse, 2nd Floor, Assembly Room

Page 4 of _____

| Name and Address (print) | Agency | Phone # | Email | Signature |
|--------------------------|-------------------|------------------|---|-----------|
| PAUL ROOHRMER | TICGA, TX | 972-443- 2907 | paulro darmer@ | And fall |
| SHARON WATSON | 0 | | , | |
| Mwhi | CARYSON ENVIRONDE | 4739 | while Co agasor to | es Mushe |
| Belinda Stendinguxte | 211 Texas | 903 813 3546 | Boala Otexona.co. | x. 3002 |
| THUMAS (ARTEL | Brus PD | 9039657744 | | Sw. Cent |



100 W. Houston, Third Floor, Sherman, Texas 75090 Telephone: 903-813-4217 Facsimile: 903-893-5207

SIGN IN SHEET FOR: Community Mitigation Planning Team Meeting

Date: May 14, 2009

Location: Grayson County Courthouse, 2nd Floor, Assembly Room

Page of 6

| Name and Address (print) | Agency | Phone # | Email | Signature |
|--|----------------------------|-------------------------|--------------------------------|-----------|
| JOHN LASER 5757 Wardiney, MANN Houston Tros7 | | 713-267-2979 | john.laser@aeom.cm | Gelel Man |
| Bart Standley 5757 woodway Hou. Tr. 77057 | AECOM | | beert. Standler, a crecom. com | Janesey |
| | Grayson Co. Health Dept | 913-465-1818 ext-243 | ortezae co.cpayson.tx. | and les |
| Brens Ames - P.s. Dr. rors Person | R++56 P.D. | | | 3 C |
| | | | | |



100 W. Houston, Third Floor, Sherman, Texas 75090 Telephone: 903-813-4217 Facsimile: 903-893-5207

SIGN IN SHEET FOR: Community Mitigation Planning Team Meeting

Date: May 14, 2009 Location: Grayson County Courthouse, 2nd Floor, Assembly Room Page

| Name and Address (print) | Agency | Phone # | Email | Signature |
|--|---------|-------------------|--------------------|-------------|
| Staci Birnbay 72000 DAHAS PRWY Ste DAHAS, TR 75248 | h AECOM | (972) 736-3028 | Staci. Birnbaum@Ad | Econ.com fr |
| Bis Por Russ | CAY OF | 904 AS 19 | | Fie Gao Que |
| | | | | |
| | | | | |
| | | | | |



GRAYSON COUNTY OFFICE OF EMERGENCY MANAGEMENT

PUBLIC NOTICE

A meeting of the Grayson County Community Mitigation Action Team will be held at the Grayson County Courthouse, 100 W. Houston, Sherman, Texas, in the Second Floor Assembly Room, on Thursday, May 14, 2009, at 9:00 AM for the purpose of organizing the Team to develop the Grayson County Hazard Mitigation Action Plan. The Committee includes representatives of Grayson County and incorporated communities within the county. During the coming months, the Committee will be assessing the risks to persons and property posed by natural and manmade hazards within Grayson County and will be proposing mitigation actions to reduce the potential damage that may be caused by events such as tornadoes, flooding, severe winter weather, and other disasters.

Upon completion, the Grayson County Hazard Mitigation Action Plan will be adopted by the participating jurisdictions and submitted to the Governor's Division of Emergency Management and FEMA for approval. State and federal approval of the plan will allow the participating jurisdictions to receive state and federal hazard mitigation funding to assist communities with implementing local hazard mitigation projects.

This meeting will be open to the public and additional information may be obtained by contacting:

Sarah E. Somers Emergency Management Coordinator Grayson County, 100 W. Houston, Sherman, TX 75090 Office 903.813.4217 Fax 903.893.5207 BB 903.814.7866

Persons with disabilities who plan to attend this meeting and who may need auxiliary aids or services are requested to contact Sarah Somers at 903-813-4217 no later than 8 a.m. the morning of the meeting so that appropriate arrangements can be made.

Posted by the Graypon County Club on 5/11/09 Please note correction below.

Sarah E. Somers Emergency Management Coordinator Grayson County, 100 W. Houston, Sherman, TX 75090 Office 903.813.4217 Fax 903.893.5207 BB 903.814.7866

From: Sarah Somers

Sent: Friday, August 07, 2009 3:15 PM

Subject: Reminder: Notice of Meeting/Workshop of the Grayson County Community Mitigation

Action Team

Importance: High

TO ALL MEMBERS OF THE GRAYSON COUNTY COMMUNICATION COMMUNITY MITIGATION ACTION TEAM:

Please be reminded of our upcoming workshops designed to assist us in developing specific mitigation action strategies to reduce the impact of disaster on the people and property in Grayson County.

Future funding opportunities as well as approval of our final Plan hinge on this part of the planning process: we must define two actions for each hazard we have identified in our County. Attached are some additional worksheets (I know, I know, more homework!) we will be asking each municipality (as well as each Commissioner for project and actions within their respective precincts) to complete. The workshop is designed to assist you in completing these items.

We have asked our consultant to facilitate multiple sessions of the same workshop in order to make it possible for those who cannot attend during the day to come in the early evening – and vice versa.

The current schedule of workshops is:

Thursday, August 13, 2009
Mitigation Action Planning Workshops
Grayson County Courthouse
Second Floor Assembly Room
100 W. Houston
Sherman, Texas 75090

9 AM: Workshop for all municipalities and the public

11 AM: Workshop for Commissioners and Foremen; Grayson County Planning; Grayson County Flood Plain Management; NCRS

2 PM: City of Denison specific workshop

3 PM: City of Sherman specific workshop

5 PM: Workshop for all municipalities and the public (duplicate of 9 AM session)

Community mitigation action planning team members and the public are welcome to attend any of these sessions, however, the content of some may not be relevant to your purpose. Please do

not hesitate to contact me with questions or for assistance in determining which session might be an appropriate use of your time.

Regards, Sarah E. Somers Emergency Management Coordinator Grayson County, 100 W. Houston, Sherman, TX 75090 Office 903.813.4217 Fax 903.893.5207 BB 903.814.7866

Sarah Somers

From:

Sarah Somers

Sent:

Wednesday, May 06, 2009 2:47 PM

Subject:

Grayson County Community Mitigation Planning Team Meeting, Thursday, May 14, 2009, 9 AM

Importance: High



TO ALL GRAYSON COUNTY COMMUNITY MITIGATION PLANNING TEAM MEMBERS:

The initial meeting with our consultant, AECOM, is scheduled for:

Time: 9:00 AM

Date: Thursday, May 14, 2009

Location; Grayson County Courthouse Assembly Room, Second Floor, 100 W. Houston, Sherman, Texas

The purpose of this meeting is to bring together the full Grayson County community mitigation planning team for the first time with AECOM and:

- · discuss planning accomplished to date;
- · discuss and begin the inventory of relevant, collateral plans, studies, programs and reports;
- identify and begin collection of readily available information as to existing hazards;
- · identify and begin assessment of community capabilities; and
- further refine the county-wide mitigation planning process.

Please do not hesitate to contact me if you would like additional information. The meeting is not anticipated to last longer than 90 minutes.

Regards, Sarah E. Somers Emergency Management Coordinator Grayson County, 100 W. Houston, Sherman, TX 75090 Office 903.813.4217 Fax 903.893.5207 BB 903.814.7866 tally."

ta shows into two ent hires y quickly, the jobs the law, who have ncy for a fore suc-s.

n cartels' neaper to ral thouwa load; by than the ship-Stewart ce presibiligence na recent are sim-

The men and women who were caught described their jobs as prestigious and well paid for the small border towns where they grew up. An entry-level CBP officer earns \$37,000 a year in Laredo, and within a

4101 Wesley St. Ste. B Greenville, Texas 75401 www.drjackthomas.com



PUBLIC NOTICE

Two separate workshop opportunities for the Grayson County Community Mitigation Action Team and the public will be offered at the:

Grayson County Courthouse 100 W. Houston Second Floor Assembly Room Sherman, Texas

on Thursday, August 13, 2009. Both workshops will be identical, one held at 9:00 AM and the other at 5:00 PM to provide ample opportunity for public input and comment on the development of mitigation action strategies to reduce the impact of disaster on the people and property in Grayson County.

This is one of the steps necessary to develop the Grayson County Hazard Mitigation Action Plan. The Planning Committee working in the development of this plan includes representatives of Grayson County and incorporated communities within the county.

Upon completion, the Grayson County Hazard Mitigation Action Plan will be adopted by the participating jurisdictions and submitted to the Governor's Division of Emergency Management and FEMA for approval. State and federal approval of the plan will allow the participating jurisdictions to receive state and federal hazard mitigation funding to assist communities with implementing local hazard mitigation projects.

This meeting will be open to the public and additional information may be obtained by contacting:

Sarah E. Somers County Emergency Management Coordinator Grayson County, 100 W. Houston, Sherman, TX 75090 Office 903.813.4217 Fax 903.893.5207 Email somerss@co.grayson.tx.us

! tions

LIFE

ty

80111

com

orsed ms have







Updated: 6:57 PM Jul 16, 2009

Grayson Co. Emergency Management hold public meeting on mitigation plan

GRAYSON COUNTY, TX -- We have experienced tornadoes and flooding in the area over the past few years. Now Grayson County is working toward a plan that would reduce the amount of potential damage those natural disasters cause. Rashi Vats has details on the plan and how it could save you money.

Posted: 6:39 PM Jul 16, 2009

Reporter: Rashi Vats

Email Address: rashi.vats@kxii.com

GRAYSON COUNTY, TX -- We have experienced tornadoes and flooding in the area over the past few years. Now Grayson County is working toward a plan that would reduce the amount of potential damage those natural disasters cause. Rashi Vats has details on the plan and how it could save you money.

The floods in the summer of 2007 flooded much of the area, closing down stores and destroying homes. But Grayson County wasn't able to get millions of dollars in federal grant money because they didn't have a mitigation plan because they had never had the funds to create one.

"You do mitigation planning because it is the foundation of keeping a community safe, but there is \Box a bonus at the end of this particular planning project," Grayson County Emergency Management coordinator Sarah Somers says.

That bonus is that the county will become eligible to apply for grant money from FEMA when a natural disaster occurs.

The plan is a plan of action.

"It is very important to me that people understand that they can increase the level of safety in their individual households and that is where it has to start. That is why this was a public meeting today," Somers said Thursday.

Brenda Gasperish has helped cities and counties in Texas develop a mitigation plan. She's seen it help firsthand by getting money for individuals to help repair their homes.

"To be prepared for these disasters, it saves lives and reduces property damage," Gaperish says.

Federal money would be used to buy storm shelters in the county, build safe rooms for homes, and

fund flood control projects.

"The better people are prepared, the more they have thought through all of those what if questions, the better they respond. We play like we practice."

Grayson County is scheduled to submit their plan to FEMA in 2010, which is when FEMA is supposed to review the plans and then approve or disapprove the county from possibly receiving federal grant money.

Find this article at:

http://www.kxii.com/home/headlines/50978927.html

Check the box to include the list of links referenced in the article.

Copyright © 2002-2008 - Gray Television Group, Inc.





Grayson Co. Emergency Management hold public meeting on mitigation plan


Posted: 6:39 PM Jul 16, 2009

Last Updated: 6:57 PM Jul 16, 2009

Reporter: Rashi Vats

Email Address: rashi.vats@kxii.com

Click to play video



GRAYSON COUNTY, TX -- We have experienced tornadoes and flooding in the area over the past few years. Now Grayson County is working toward a plan that would reduce the amount of potential damage those natural disasters cause. Rashi Vats has details on the plan and how it could save you money.

The floods in the summer of 2007 flooded much of the area, closing down stores and destroying homes. But Grayson County wasn't able to get millions of dollars in federal grant money because they didn't have a mitigation plan because they had never had the funds to create one.

"You do mitigation planning because it is the foundation of keeping a community safe, but there is a bonus at the end of this particular planning project," Grayson County Emergency Management coordinator Sarah Somers says.

That bonus is that the county will become eligible to apply for grant money from FEMA when a natural disaster occurs.

The plan is a plan of action.

"It is very important to me that people understand that they can increase the level of safety in their individual households and that is where it has to start. That is why this was a public meeting today," Somers said Thursday.

Brenda Gasperish has helped cities and counties in Texas develop a mitigation plan. She's seen it help firsthand by getting money for individuals to help repair their homes.

"To be prepared for these disasters, it saves lives and reduces property damage," Gaperish says.

Federal money would be used to buy storm shelters in the county, build safe rooms for homes, and fund flood control projects.

"The better people are prepared, the more they have thought through all of those what if questions, the better they respond. We play like we practice."


Grayson County is scheduled to submit their plan to FEMA in 2010, which is when FEMA is supposed to review the plans and then approve or disapprove the county from possibly receiving federal grant money.


| F | i | r | 1 | d | t | h | i | S | a | ri | ti | C | le | a | t: |
|---|---|---|---|---|---|---|---|---|---|----|----|---|----|---|----|
| | | • | ٠ | | • | | | - | | | | • | | • | |

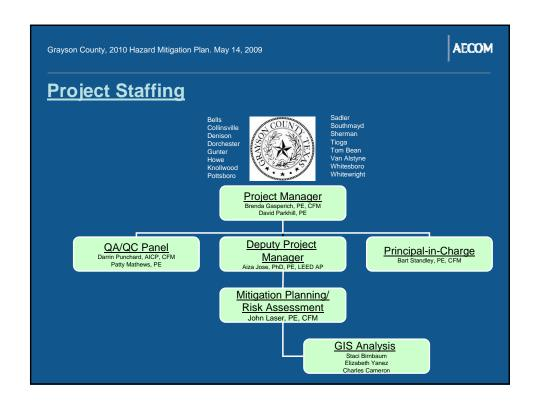
http://www.kxii.com/home/headlines/50978927.html

Check the box to include the list of links referenced in the article.

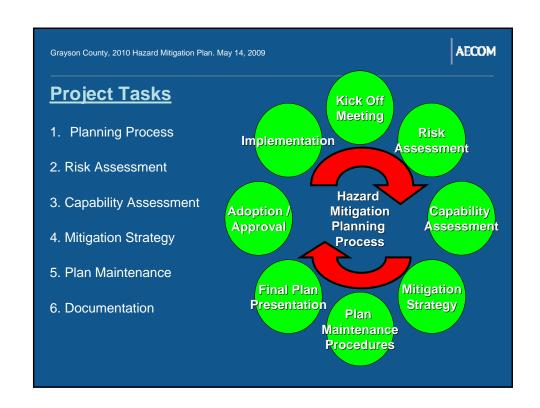
Copyright © 2002-2008 - Gray Television Group, Inc.












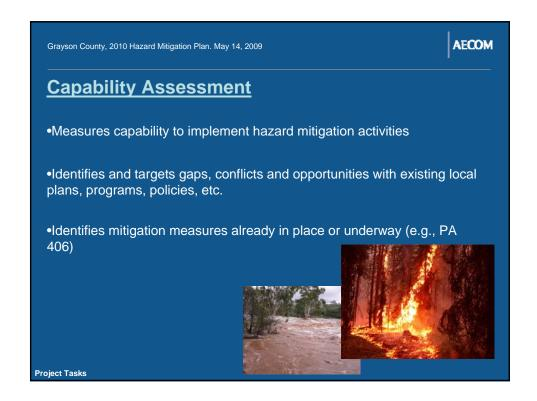











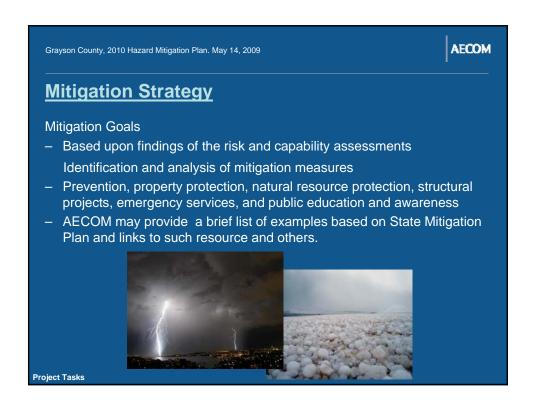










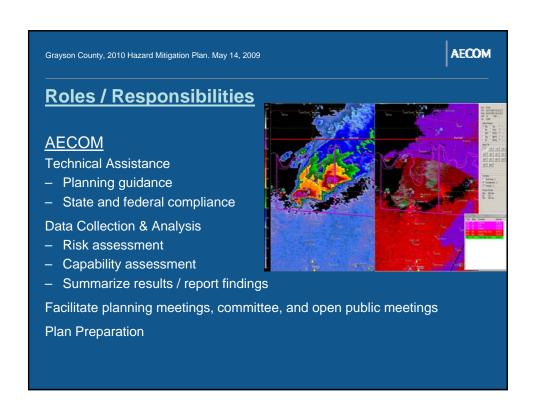












Grayson County, 2010 Hazard Mitigation Plan. May 14, 2009

AECOM

Roles / Responsibilities

Grayson County

Active participation in planning process

- Data collection and exchange
- Public awareness and stakeholder involvement
- Arrange and host LHMPC meetings
- Mitigation strategy development
- Plan review & feedback

Plan Adoption



Grayson County, 2010 Hazard Mitigation Plan. May 14, 2009

AECOM

Roles / Responsibilities

Grayson County (cont'd)

Project management

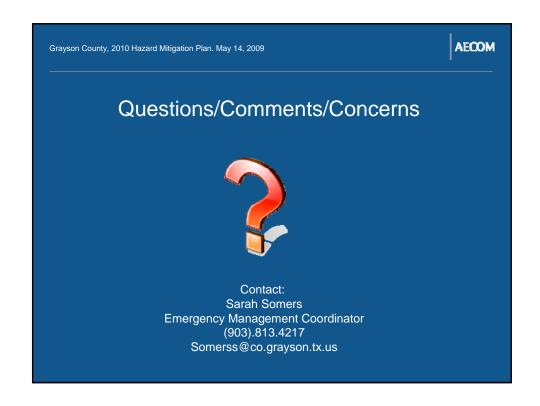
- Central point of contact (Sarah Somers)
- Communication and coordination with participating jurisdictions, GDEM and FEMA







| Grayson County, 2010 Hazard Mitigation Plan. May 14, 2009 | | | | | | | | | | |
|---|-------------------------|--|--|--|--|--|--|--|--|--|
| Project Schedule | | | | | | | | | | |
| Meet | tings | | | | | | | | | |
| Mitigation Planning Committee Meeting | May 14, July, September | | | | | | | | | |
| Open Public Meetings | May14, July, December | | | | | | | | | |
| Miles | Milestones | | | | | | | | | |
| Submission of Draft Risk Assessment & Capability Assessment | July | | | | | | | | | |
| Submission MAP to local Jurisdictions | August | | | | | | | | | |
| Submission of Final Draft Hazard Mitigation Plan to Grayson County | September | | | | | | | | | |
| Submission of Draft Plan to GDEM/FEMA | October | | | | | | | | | |
| Completion of Final Plan | December | | | | | | | | | |
| Submission of Final Plan to GDEM/FEMA | March 2010 | | | | | | | | | |



Meeting Minutes

Subject Grayson County Kickoff Meeting With Planning Committee

Project reference Grayson County Hazard Mitigation Plan

Place Grayson County Courthouse, 2nd Floor, Assembly Room

Meeting date May 14, 2009

Attendees (List Attached)

Date prepared May 18, 2009

Prepared by Aiza Jose

Distribution Sarah Somers, Bart Standley, John Laser, Darrin Punchard, David

Parkhill, File

- Sarah Somers opened the meeting and asked participating jurisdictions to introduce themselves. Sarah Somers introduced AECOM team as the technical support to elaborate the Hazard Mitigation Plan (HMP).
- Bart Standley Project Director with AECOM introduced the AECOM team proposed the project and those AECOM team members attending the meeting.
- Aiza Jose officially announced the commencement of the planning stages of the Hazard Mitigation Plan with the kickoff meeting.
- John Laser offered a power point presentation with the steps needed for the
 preparation of HMP (presentation attached). The presentation outlined the general
 purpose of having a HMP and roles and responsibilities of Grayson County,
 participation counties, and AECOM. Sarah Somers was identified as the point of
 contact for the local jurisdictions and AECOM.
- John Laser walked the audience through the Capabilities Assessment Survey and requested the participating jurisdictions, individual input or information for their jurisdiction. Printed surveys were provided for each participating jurisdiction along self-addressed envelopes for return. Electronic copies were provided to Sarah Somers for posting in the Grayson County Website.

29

- Sarah Somers requested participation from attendees and committed herself to follow up with those jurisdictions not attending the meeting.
- Sarah Somers informed that those jurisdictions not providing requested input and attending the meetings along the process will be withdrawn from participating on the HMP.
- City of Whitewright Mayor Bill Goodson provided information about a current culvert failure issue occurring in Whitewright.
- City of Southmayd Mayor Mr. Daniel Pepe expressed concern about spending time in this effort and then obtaining funding that would be located mostly towards the big cities and not his. Sarah Somers clarified that the funding can be obtained on individual basis by each jurisdiction once the HMP is approved and implemented.
- The meeting was closed by questions and comments. One question was in regards of whether the HMP would become obsolete with the growth coming from the Metroplex and going north towards Grayson. John Laser and Sarah Somers explained the "living" nature of the document and the continuous improvement process that would require update of the plan at least every 5 years.

July 16, 2009 Meeting



100 W. Houston, Third Floor, Sherman, Texas 75090 Telephone: 903-813-4217 Facsimile: 903-893-5207

SIGN IN SHEET FOR:

Mitigation Planning Team Meeting & Review of Assessments

Date: July 16, 2009, 9 AM Location: Grayson County Courthouse, 2nd Floor, Assembly Room

| Agency | Phone # | Email | Signature |
|---------------|--------------------------------------|---|---|
| Grazisa Couly | (93)813-425 | priced & Congrayion re | cu VarPi |
| AE00M | 713-267-2970 | 1 joya. LASEL@ GEODM.COM | Jaleb John |
| AECOM | | | VI A |
| SON Public | 9037935/185 | gandenson @ cobleane. | Though andrewer |
| 7006 | (903) 614- | blindsay848 costh/mk. not | Ol Jul |
| | GRAZION COULY AECOM AECOM SON PUBLIC | GRAZIONI (900)813-4258 AECOM 713-267-2970 AECOM (972)735 3028 SON PUBLAC 9038935185 | Бладаль Соль, (903)813-4250 price/ В Сондандаль го AECOM 713-267-2979 jour. LASSEC accord.com АЕСОМ (972)735 3028 Stack Birentmum & AECOM SON PUBLIC 9038935185 9 anderson @ cobleane. |



100 W. Houston, Third Floor, Sherman, Texas 75090 Telephone: 903-813-4217 Facsimile: 903-893-5207

SIGN IN SHEET FOR:

Mitigation Planning Team Meeting & Review of Assessments

Date: July 16, 2009, 9 AM Location: Grayson County Courthouse, 2nd Floor, Assembly Room

| Name and Address (print) | Agency | Phone # | Email | Signature |
|-----------------------------|-----------------------|--------------|-------------------------------------|--------------|
| Jeff Stanley | City of Howe | 900 8154/275 | mayor, cityothowe @ verizor, net | MA |
| Kevin M. FARley | City of Pottstoro | 903 786-2281 | Kfarley@futulnet.us | Kum Wi Fulan |
| MICHAEL MANTER | City of Williams BERO | 903-564-3311 | WHITESBORDTEXAS.COM | Wished Want |
| SEF SCHWEIDE | Grayson Co | 90381342 | SCONEINERT Clo. GRAYSON. TK. US | AMAL |
| Tim White | GRAGOL CO | 813.4739 | White O co glayer Tars | Ruskie |



100 W. Houston, Third Floor, Sherman, Texas 75090 Telephone: 903-813-4217 Facsimile: 903-893-5207

SIGN IN SHEET FOR:

Mitigation Planning Team Meeting & Review of Assessments

Date: July 16, 2009, 9 AM Location: Grayson County Courthouse, 2nd Floor, Assembly Room

Page 3 of 10

| Name and Address (print) | Agency | Phone # | Email | Signature |
|-----------------------------|---------|----------------|--------------------|--------------|
| Theresa Candle | C17,025 | Jeiman 903-392 | 1227 | J. Canole |
| POBOX1104 Sher | man | | theresaceci, sh | grmant x, us |
| Rick Springer | 1 1 | 2 905 89263 | 97 Firstnews@kxii. | com fr. |
| | | | | |
| | | | | |
| | | | | |



100 W. Houston, Third Floor, Sherman, Texas 75090 Telephone: 903-813-4217 Facsimile: 903-893-5207

SIGN IN SHEET FOR:

Mitigation Planning Team Meeting & Review of Assessments

Date: July 16, 2009, 9 AM Location: Grayson County Courthouse, 2nd Floor, Assembly Room

Page_______ of_______

| Name and Address (print) | Agency | Phone # | Email | Signature |
|--------------------------|------------|---------|-----------------------|-----------|
| Johnnywalda | P G1A436N6 | 903 | waldipje Co. Silysont | -45 / 4 |
| | | | | |
| | | | | |
| | | | | |
| | | | | |



100 W. Houston, Third Floor, Sherman, Texas 75090 Telephone: 903-813-4217 Facsimile: 903-893-5207

SIGN IN SHEET FOR:

Mitigation Planning Team Meeting & Review of Assessments

Date: July 16, 2009, 9 AM Location:

Location: Grayson County Courthouse, 2nd Floor, Assembly Room

Page 5 of 10

| Name and Address (print) | Agency | Phone # | Email | Signature |
|-----------------------------|---------------------|-------------------|---------------------------|-----------|
| HENRY GEDERIAN | Scattlemay D PD | (903) 818-7745 | HODENSAUG NEN.CO. | 99 Jun |
| Lessie Liles | Tyson Foods | 903 891-6013 | Jessie Liles & Tyson Com | Ama D |
| LOHA CHERRY | HOWE RD. | 903 532-8971 | LOWE POLICE @ VOL ZONINGT | 500 |
| WILMER KINSEY | GRAZION COUNTY ARES | 903 | w Bid cy 1 @ Vew 200, MET | Wax |
| Michael Jones | | 903-815-0486 | Howetekas WMSN. Com | Mikalifor |



100 W. Houston, Third Floor, Sherman, Texas 75090 Telephone: 903-813-4217 Facsimile: 903-893-5207

SIGN IN SHEET FOR:

Mitigation Planning Team Meeting & Review of Assessments

Date: July 16, 2009, 9 AM

Location: Grayson County Courthouse, 2nd Floor, Assembly Room

Page 6 of 10

| Name and Address (print) | Agency | Phone # | Email | Signature |
|--------------------------|--------------------|------------------|---------------------|-------------------|
| Brenda Gasperi | h AECan | 972-735- 3041 | brenda. gas perich | Brenda S Ragerich |
| Chert Sul | City of Denis, | 903-464-444 | | Mels |
| Gorden Wiga | Denison | 903-4194-442 | | Clapp |
| BILL RAY | DENISOU | 903-464-447 | BRAY ECITY of DENIE | SON MA |
| David LongTON | AMERICON Ped Cross | 903-465-1330 | | WD Compton |



100 W. Houston, Third Floor, Sherman, Texas 75090 Telephone: 903-813-4217 Facsimile: 903-893-5207

SIGN IN SHEET FOR:

Mitigation Planning Team Meeting & Review of Assessments

Date: July 16, 2009, 9 AM Location: Grayson County Courthouse, 2nd Floor, Assembly Room

Page 7 of 10

| Name and Address (print) | Agency | Phone # | Email | Signature |
|--------------------------|------------------|-----------------|-------|---------------|
| BILL Hellington | 2000 | 903-357 6754 | | Buildengtine |
| PANIEL Pape | City of SOMHMAYD | 903-818 | | Daniel F. Pge |
| | | | | |
| | | | | |
| | | | | |



100 W. Houston, Third Floor, Sherman, Texas 75090 Telephone: 903-813-4217 Facsimile: 903-893-5207

SIGN IN SHEET FOR:

Mitigation Planning Team Meeting & Review of Assessments

Date: July 16, 2009, 9 AM

Location: Grayson County Courthouse, 2nd Floor, Assembly Room

| Name and Address (print) | Agency | Phone # | Email | Signature |
|---|-------------|------------------|-----------------------------|-------------------|
| Steshanie Davidson 1122 Golden Road Sherman, 1x 75090 | 7006 | 903 - 813 - 3504 | Sdavidsan@texama.cog.tx. | toopen ladon |
| DAUL RODARMER PO BOX 206 77064,747627 | (100A. F.1) | 972-443 2907 | paul rodarmer @ Acc. (cm | Rud |
| Virginia Hughes 100 W. Houston Sherman, TX 75090 | Grayson Co | 903-813-4251 | hughesv@co.grayson.tx.us | Viviginia Houghes |
| Ruth Am Coll, Box 247 Van Abslyse 7529 | as city | 903-818-278 | ruthacolline Dealte col, | Les C. Cose |
| - ann a re- | | | | |




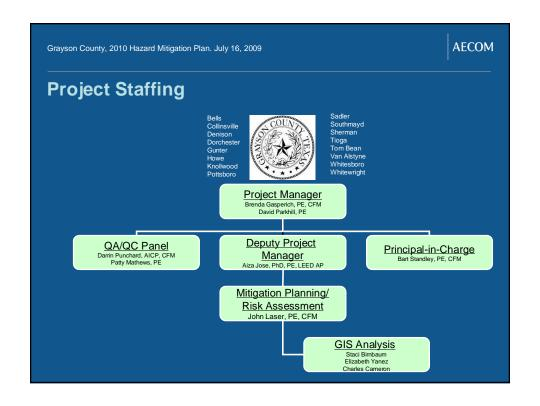
100 W. Houston, Third Floor, Sherman, Texas 75090 Telephone: 903-813-4217 Facsimile: 903-893-5207

Mitigation Planning Technical Assistance for Sadler, Tom Bean, Van Alstyne and Collinsville

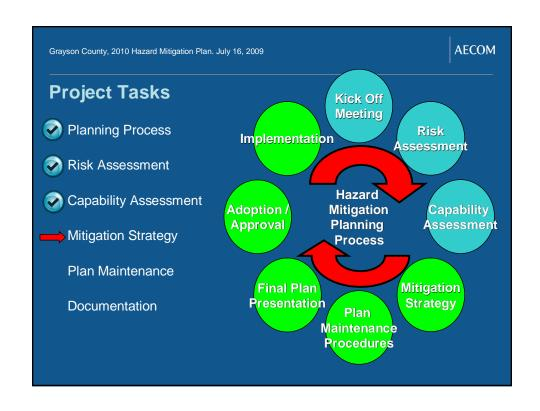
Date: July 23, 2009 Location: Second Floor Assembly Room Page _____ of _____


| Name (please print) | Agency | Phone # | Email | Signature |
|----------------------|-----------------------|--------------|-----------------------------|---------------|
| VAN PRICE | Grayaca Count | 903 8134217 | price/Q congrayous Th | us Vu Pri |
| Bii HERRINGTON | City VAN ALSTYNE, TX. | 903-357-6754 | CHYMANAger @ Ci. VAN-ALSTXI | & Bon Demater |
| BILL LINDSMY | V 106 | 903-214-934 | e blinday expenditue | 6W/ |
| Sarah Somers | GCOEM | 903-813-42 | 1 | |
| | | | | |
| | | | | |
| | | | | |
| , | | | | |

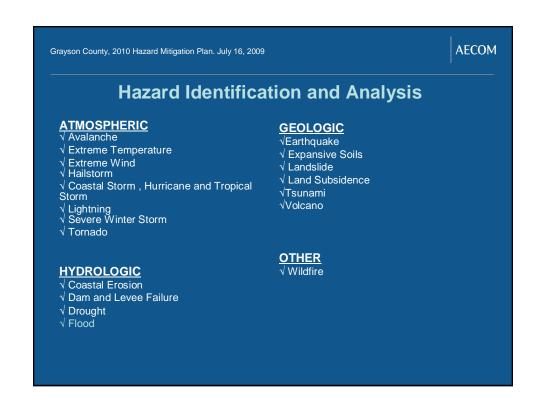




| on County, 2010 Hazard Mitigation Plan. July 16, 2009 | AEC |
|--|-------------------------|
| Project Scl | nedule |
| Meetings | |
| Mitigation Planning Committee Meeting | May 14, July, September |
| Open Public Meetings | May14, July, December |
| Mitigation Workshop | August 13 |
| Milestone | S |
| Submission of Draft Risk Assessment & Capability Assessment | July |
| Submission MAP to local Jurisdictions | August |
| Submission of Final Draft Hazard Mitigation Plan to Grayson County | September |
| Submission of Draft Plan to GDEM/FEMA | October |
| Completion of Final Plan | December |
| Submission of Final Plan to GDEM/FEMA | March 2010 |







A Priority Risk Index (PRI)

| High Risk (PRI 3 – 4) | Drought Extreme Temperature Flood Hailstorm Severe Winter Storm Tornado Wind Storm |
|---------------------------------|--|
| Moderate Risk (PRI 1.1 -2.9) | Dam & Levee Failure Expansive Soils Land Subsidence Lightning Wildfire |
| Low Risk (PRI 0.50 – 1) | Landslide Earthquake |
| No Risk (PRI 0 – 0.49) | Avalanche Coastal Erosion Coastal Storm (Hurricane/Tropical Storm) Tsunami Volcano |

A Priority Risk Index (PRI) was developed with the purpose of categorizing potential hazards for Grayson County and ranks each hazard as high, moderate, low, or no risk.

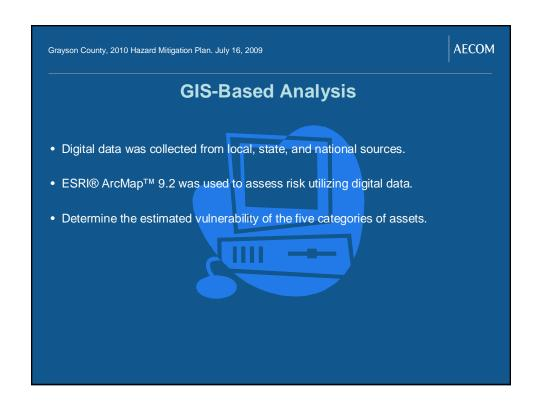
Grayson County, 2010 Hazard Mitigation Plan. July 16, 2009

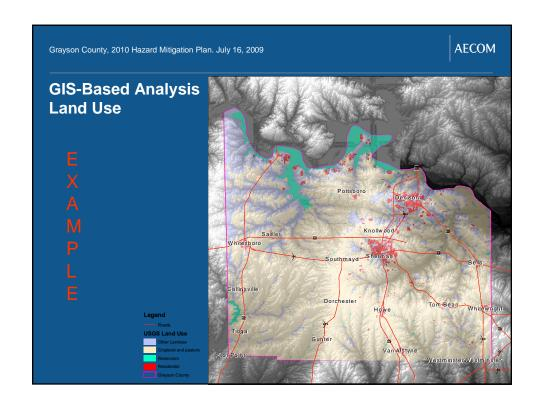
AECOM

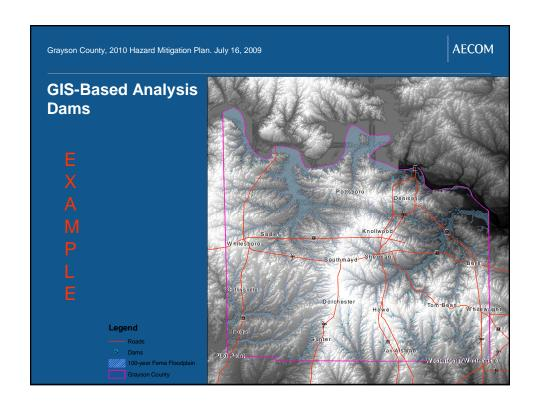
Vulnerability Assessment

- The14 natural hazards that, based on the PRI calculations, are considered to pose a high, moderate or low risk to Grayson County.
- Five vulnerable categories of assets
 - Population (number of people residing in Grayson)
 - Improved Property (All developed properties)
 - Emergency Facilities (Fire station, police stations and hospitals
 - Critical Facilities (schools and historic places)
 - Critical Infrastructure (airports, natural gas facilities, wastewater facilities, potable water treatment facilities, wastewater treatment facilities, dams, and bridges)

| Analysis u | sed Hazards in | Vulnerability | Assessment |
|---------------------|--------------------|----------------------|----------------------|
| | | | |
| Hazard | GIS-Based Analysis | Statistical Analysis | Qualitative Analysis |
| Extreme Temperature | | | |
| Extreme Wind | | | |
| Hailstorm | √ | | |
| Lightning | | | |
| Server Winter Storm | | | |
| Tornado | | | |
| Dam & Levee Failure | | | √ |
| Drought | √ | | |
| Flood | √ | | |
| Earthquake | | | √ |
| Expansive Soils | | | √ |
| Landslide | | | √ |
| Land Subsidence | | | √ |
| Wildfire | √ | | |







Statistical Analysis

- A statistical risk assessment uses statistical and mathematical tools to predict a hazard's frequency of occurrence and estimated impacts.
- Data was collected from recorded historic event information using NCDC storm events database, census block data from the 2000 U.S. Census, and HAZUS-MH®
- The statistical analysis for each hazard event is conducted by calculating the annualized personal and property losses resulting from the hazard events

Grayson County, 2010 Hazard Mitigation Plan. July 16, 2009

AECOM

DANGER END OF STORM

Qualitative Analysis

- An analysis was made for five of the hazards representing low risk to Grayson County based on information obtained from The State of Texas Mitigation Plan.
- Information regarding these events is unattainable at the present time, it will be an objective in the five year planning cycle update.

Annualized Losses

| Hazards Events | Expected Fatalities | Percent (%) Fatality Ratio | Expected Injuries | Percent (%) Injury Ratio | Expected Property Losses | Percent (%) Loss Ratio | Expected Crop Loss | Expected Crop Loss per Acre |
|------------------------|------------------------|-------------------------------------|----------------------|--------------------------------|--------------------------------|------------------------------|-----------------------|--------------------------------------|
| Flood | 0.052 | 0.0033 | | | \$425,000 | 0.006 | | |
| Hail | | | | | \$253,629 | 0.0036 | | |
| Drought | | | | | \$2,063,743 | 0.0289 | \$53,745,624 | \$126 |
| Extreme Temperature | 0.91 | 0.0008 | | | | | | |
| Extreme Wind | 0.155 | 0.0016 | | | \$51,962 | 0.001 | | |
| Lightning | | | | | \$4,828 | 0.000 | | |
| Winterstorm | 0.17 | 0.0002 | | | \$2,433,438 | 0.034 | | |
| Tornados | 0.034 | 0.0001 | 0.845 | 0.0040 | \$1,413,244 | 0.020 | | |

Grayson County, 2010 Hazard Mitigation Plan. July 16, 2009

AECOM

Capability Assessment

The capability assessment examines the ability of Grayson County and participating jurisdictions to implement and manage a comprehensive mitigation strategy.

- •Measures capability to implement hazard mitigation activities
- •Identifies and targets gaps, conflicts and opportunities with existing local plans, programs, policies, etc.
- •Identifies mitigation measures already in place or underway (e.g., PA 406)

Project Tasks

Next Steps

Ongoing efforts:

Public outreach

Following efforts:

Mitigation Actions Workshop

Determine actions to achieve Mitigation Goals
Participating Jurisdictions identify each action using "STAPLEE"

Schedule next round of meetings



Meeting Minutes

Subject Second Meeting with Planning Committee

Project reference Grayson County Hazard Mitigation Plan

Place Grayson County Courthouse, 2nd Floor, Assembly Room

Meeting date July 16, 2009

Attendees (Attached List)

Date prepared July 17, 2009

Prepared by Staci Birnbaum

Distribution: Sarah Somers, AECOM team, file

- Sarah Somers opened the meeting and asked the participating jurisdictions to introduce themselves. Sarah Somers introduced AECOM team as the technical support to elaborate the Hazard Mitigation Plan (HMP).
- Brenda Gasperich, project director with AECOM introduced the AECOM team, welcomed the attending jurisdictions, and introduced the topics to be discussed during the meeting.
- John Laser provided a presentation summarizing the progress, results obtained, and next steps for the preparation of the HMP (presentation attached). He led the audience through the process used to conduct the Risk Assessment, which includes the Hazard Profiling and the Vulnerability Assessment.
- Sarah Somers requested input from the participating jurisdictions and public regarding storm event information. She explained that certain hazard events do not get recorded into the databases used to collect the information, and that jurisdictions need to update the lists of hazard events used for the analysis.
- Sarah will be posting a copy of the draft of HMP on Grayson County's website, for jurisdictions to view the progress and add their suggestions.
- Brenda concluded the presentation and informed the participants of the next steps of the HMP which would involve setting up the mitigation goals and strategy.

- She informed the participants of the next workshops scheduled for August 13th (form 9am to 5pm).
- AECOM will provide Grayson County and its jurisdictions with worksheets for the development of mitigation action goals. The worksheets will be provided in the next couple of weeks.
- Sarah Somers will be e-mailing the worksheets to each jurisdiction.
- The meeting was closed by questions and comments from a few of the participants.
- A representative of the Grayson County Red Cross asked whether electrical generation plants and grids in Grayson County were incorporated in the analysis. He asked if we could include this in the plan as a vulnerable asset.
- John Laser and Staci Birnbaum agreed this type of information could be included under critical infrastructure, and if available would be included in the HMP.
- Stakeholder of Tyson Foods asked at what point the HMP would include manmade hazards.
- John Laser responded saying that FEMA would like to see these in a HMP, but is not required at this time. It will be up to the community to decide if man-made hazards should be updated in the next 5-year cycle for the HMP.
- City of Southmayd Mayor, Mr. Daniel Pepe, provided information about current dam leakage and flooding of community roads. He informed AECOM he will be involving the community by holding meetings to develop mitigation actions to be proposed for the HMP.
- The meeting was open to the public. Reporters from local Channel 10 (KTEN) and Channel 12 (KXII) filmed the meeting and aired a report on TV and internet. The report from Channel 10 news requested from input from the community regarding historical hazard events in the County via contact with Sarah Somers.

August 13, 2009 Meeting



100 W. Houston, Third Floor, Sherman, Texas 75090 Telephone: 903-813-4217 Facsimile: 903-893-5207

SIGN IN SHEET FOR: Grayson County Community Mitigation Action

Planning Sessions

Date: August 13, 2009 _____ Location: Grayson County Courthouse, 2nd Floor, Assembly Room Page / of _____

| | Name and Address (print) | Agency | Phone # | Email | Signature |
|---|-----------------------------|----------------|-----------------|--|----------------|
| 0 | VAN PRICE | Grayson County | 903 813 4258 | Price 1@ Congrays | POTRIUS Va Pri |
| | Sould Offered | HOWE P.D. | | HOWE POLICE EVENIZON. NOT | 2C |
| / | Bill - | VAN ALSTYNE | 903-357-6757 | CHYMANAGER Ci. VAN - ALSTYNETY. Com | Bos Benefin |
| | BILL LINDSAY | VCOG | 903-814 | eanthlink.net | 61/19 |
| | STACI ZIRNDAUM | AECOM | 972 735-3028 | Staci-Birnbaum @ AECOM. LOM | John. |
| | 1)1.2.1,00 | | | | |



100 W. Houston, Third Floor, Sherman, Texas 75090 Telephone: 903-813-4217 Facsimile: 903-893-5207

SIGN IN SHEET FOR: Grayson County Community Mitigation Action

Planning Sessions

Date: August 13, 2009 _____ Location: Grayson County Courthouse, 2nd Floor, Assembly Room Page _____ of _____

| | Name and Address (print) | Agency | Phone # | Email | Signature |
|---|-----------------------------|-------------------|--------------|--------------------------|-------------------|
| | H. J. Gerenn | SOUTHWAYD PO | 903 FGF-1212 | Howard prosecon | The Second second |
| • | Roth Am Collins | City o Van | | cuthacollins C | Luckler Caker |
| | | City of Pottsboro | 1 | | Hamille Jules |
| | JOHN WHITE | Gry of SANET | 903 436 7432 | jao. White . 803 Ruenson | La Alder |
| | PHAL RODARMER | 7106A (CAY CI=) | 972 443 2907 | paulvodarmen @ . | Ran |



100 W. Houston, Third Floor, Sherman, Texas 75090 Telephone: 903-813-4217 Facsimile: 903-893-5207

Grayson County Community Mitigation Action SIGN IN SHEET FOR:

Planning Sessions

Date: August 13, 2009 _____

Location: Grayson County Courthouse, 2nd Floor, Assembly Room Page 2 of 4

| | Name and Address (print) | Agency | Phone # | Email | Signature |
|---|-----------------------------|---------------------|-------------------|-----------------------------------|-------------|
| | arza Jose | AECOM | 972-735- 3033 | aizajose @ aecon.com | - 63.30 |
| 1 | Liz Yañez | AECOM | 972-735 - 7012 | elizabeth. yaneze acion. | W/3 |
| | / | 7x AGRILIEG | 903-813 | | |
| | Doyce White | Extension | 4203 | ja- whote Otono, Ede | Julie |
| | His Stoward | City of Sowhnigh | 868- 9420 | Southmond to a gray son eable con | This Steamt |
| | Bets Atribun | Porisson P.D | 711 2231 | Portsboro Pole Yakos (- | 7 <> |



100 W. Houston, Third Floor, Sherman, Texas 75090 Telephone: 903-813-4217 Facsimile: 903-893-5207

SIGN IN SHEET FOR: Grayson County Community Mitigation Action Planning Sessions

Date: August 13, 2009 _____ Location: Grayson County Courthouse, 2nd Floor, Assembly Room Page _____ of _____

| Name and Address (print) | Agency | Phone # | Email as the second sec | Signature |
|-----------------------------|------------------------|------------------|--|--------------------|
| MICHAEL | CITY of LUMITESFORD | 905-564-3511 | unvantex (CWH MESBORD TEXASSE | a Stucked that |
| Brenda Gasperich | AECOM | 972-735 | Brende. gasperich & Gecon.com | Brende Strangerich |
| SaranSomers | gcom | 903-813- 4217 | Somer 55 6 co. grayson. t | eus Darah El |
| | | | | |
| | | | | |



100 W. Houston, Third Floor, Sherman, Texas 75090 Telephone: 903-813-4217 Facsimile: 903-893-5207

SIGN IN SHEET FOR: Grayson County Community Mitigation Action

Planning Sessions

Date: August 13, 2009 _____ Location: Grayson County Courthouse, 2nd Floor, Assembly Room Page ____ of ___ 3

| Name and Address (print) | Agency | Phone # | Email | Signature |
|--------------------------|-----------------|-----------------|-------------------|-----------------|
| VAN PRICE | Granin God | To 3 813 423 | e pricipos, ginsa | ix.us Va.P. |
| JACKie Crisp | Grayson Con | 903 436-5772 | | es Jako Cugo |
| Jerry White | 11 10 | 903 813.4247 | Johnte D | Corner lite |
| Soexfolensa | GRAYSON Pext. 4 | 903-821-1343 | 1. 11 aucos time | Jul Horgenson |
| mich au B | - GVAYGON | 907 72/09. | 2-8 | mickin /385 (52 |



100 W. Houston, Third Floor, Sherman, Texas 75090 Telephone: 903-813-4217 Facsimile: 903-893-5207

SIGN IN SHEET FOR: Grayson County Community Mitigation Action

Planning Sessions

Date: August 13, 2009 11 AM Location: Grayson County Courthouse, 2nd Floor, Assembly Room Page 2 of 3

| Name and Address (print) | Agency | Phone # | Email. | Signature |
|--------------------------|---------------|--------------|-------------------------|--|
| Freg Anderson | Graysoulo P4 | 903 523 | Pc+4gord@co. | The Muller |
| 207WainScott | | 4252 | ig a port. | 1200 |
| Jim White | GARYSON GEM | 903-82F 13 | 4) white i @ co yearson | The sale of the sa |
| PhiloTillet | Syxyson Pol#1 | 903.893.2033 | 4 | Aff Tilled |
| Johnne Aldro | 11 | 11 | 9 | 1/1/2 |
| JANICE SmASS | Pot 2 | 905 893 241 | S | |



100 W. Houston, Third Floor, Sherman, Texas 75090 Telephone: 903-813-4217 Facsimile: 903-893-5207

SIGN IN SHEET FOR: Grayson County Community Mitigation Action

Planning Sessions

Date: August 13, 2009 Location: Grayson County Courthouse, 2nd Floor, Assembly Room Page 3 of 3

| Name and Address (print) | Agency | Phone # | Email | Signature |
|--------------------------|-------------|---------|----------------------------------|-----------|
| David Whit lock | Gra, son Co | 903-815 | Whitlekda co, grayson. 4x, us | thunke) |
| | | | | |
| | | | | |
| | | | | |
| | | | | |



100 W. Houston, Third Floor, Sherman, Texas 75090 Telephone: 903-813-4217 Facsimile: 903-893-5207

SIGN IN SHEET FOR: Grayson County Community Mitigation Action Planning Sessions

Date: August 13, 2009 ____ Location: Grayson County Courthouse, 2nd Floor, Assembly Room Page ___ of ___

| Name and Address (print) | Agency | Phone # | Email | Signature |
|--------------------------|---------------------------------------|--------------|----------------------------|------------------|
| VAN PRICE | Grayson God | 903 813 7258 | Priced@ Co-grayum.tx | .v. VuRi |
| THOMAS A ROWN | Grayson Cong Denison VE CITIZEN | 903 463-156 | 2 tavedwine What mail, com | Thomas a Redwine |
| GleNNNorther | A CTy of Denisa | 903-464-4 | 457 gnortheuttacityofawi | son.com Sen-And |
| | | | , | |
| | | | | |



100 W. Houston, Third Floor, Sherman, Texas 75090 Telephone: 903-813-4217 Facsimile: 903-893-5207

SIGN IN SHEET FOR: Grayson County Community Mitigation Action

Planning Sessions

Date: August 13, 2009 2 PM Location: Grayson County Courthouse, 2nd Floor, Assembly Room Page 2 of 2

| | Name and Address (print) | Agency | Phone # | Email | Signature |
|---|-----------------------------|---------|---------|---------------------------|-----------|
| ✓ | Cordan Wiger | Denison | | givesne (ty of benisanian | G liby |
| Ĺ | BILL RAY | DENISON | 903-464 | Billing & City of Denison | con The |
| · | Sarak Somers | gooth | 903- | | Marial D |
| | | | | | |
| | | | | | |



100 W. Houston, Third Floor, Sherman, Texas 75090 Telephone: 903-813-4217 Facsimile: 903-893-5207

SIGN IN SHEET FOR: Grayson County Community Mitigation Action

Planning Sessions

Date: August 13, 2009 ______ Location: Grayson County Courthouse, 2nd Floor, Assembly Room Page _____ of _____

| | Name and Address (print) | Agency | Phone # | Email | Signature |
|--------|------------------------------|---------|-----------|-------------|--------------------------|
| - V | Therese Can Cidy as Shern | de | 392-7227 | theresace c | Scendle Sherre tx, 45 |
| ر | VAW PRICK | Grazion | 903 81342 | To predeco. | sum ins. Va R. |
| | | , | | , | |
| | | | | | |
| | | | | | |



100 W. Houston, Third Floor, Sherman, Texas 75090 Telephone: 903-813-4217 Facsimile: 903-893-5207

SIGN IN SHEET FOR: Grayson County Community Mitigation Action

Planning Sessions

Date: August 13, 2009 ____ Location: Grayson County Courthouse, 2nd Floor, Assembly Room Page ____ of ____

| Name and Address (print) | Agency | Phone # | Email | Signature |
|--------------------------|---------------------|--------------------|---------------------------------------|-----------------|
| H.J. GODERIAN | Southwaye PD | (903) 868-1212 | Howense ausr.com | M. La |
| VAN PRICE | Grayen Cong | 9-3-813-417 | Price/ E Co. 5 mjsm. TV | 7 0 |
| Rachel Van Cittes | | 5632 902-893-85 | rvcknollwood@gokom | Rachel Naul the |
| DANIE 1 PEPE | CHY OF SOUTHMAYD | (903) 818-7736 | MAYORSONTHMATOTIE. GRAYSONCABIE . COM | Daniff. Pyse |
| | | | | |

Sarah Somers

From:

Sarah Somers

Sent:

Friday, August 07, 2009 3:15 PM

Subject:

Reminder: Notice of Meeting/Workshop of the Grayson County Community Mitigation Action

Team

Importance: High

TO ALL MEMBERS OF THE GRAYSON COUNTY COMMUNICATION MITIGATION ACTION TEAM:

Please be reminded of our upcoming workshops designed to assist us in developing specific mitigation action strategies to reduce the impact of disaster on the people and property in Grayson County.

Future funding opportunities as well as approval of our final Plan hinge on this part of the planning process: we must define two actions for each hazard we have identified in our County. Attached are some additional worksheets (I know, I know, more homework!) we will be asking each municipality (as well as each Commissioner for project and actions within their respective precincts) to complete. The workshop is designed to assist you in completing these items.

We have asked our consultant to facilitate multiple sessions of the same workshop in order to make it possible for those who cannot attend during the day to come in the early evening – and vice versa.

The current schedule of workshops is:

Thursday, August 13, 2009
Mitigation Action Planning Workshops
Grayson County Courthouse
Second Floor Assembly Room
100 W. Houston
Sherman, Texas 75090

9 AM: Workshop for all municipalities and the public

11 AM: Workshop for Commissioners and Foremen; Grayson County Planning; Grayson County Flood Plain Management; NCRS

2 PM: City of Denison specific workshop

3 PM: City of Sherman specific workshop

5 PM: Workshop for all municipalities and the public (duplicate of 9 AM session)

Community mitigation action planning team members and the public are welcome to attend any of these sessions, however, the content of some may not be relevant to your purpose. Please do not hesitate to contact me with questions or for assistance in determining which session might be an appropriate use of your time.

Regards, Sarah E. Somers Emergency Management Coordinator Grayson County, 100 W. Houston, Sherman, TX 75090 Office 903.813.4217 Fax 903.893.5207 BB 903.814.7866 tally."

The men and women who were caught described their jobs as prestigious and well paid for the small border towns where they grew up. An entry-level CBP officer earns \$37,000 a year in Laredo, and within a

4101 Wesley St. Ste. B Greenville, Texas 75401 www.drjackthomas.com



PUBLIC NOTICE

Two separate workshop opportunities for the Grayson County Community Mitigation Action Team and the public will be offered at the:

Grayson County Courthouse 100 W. Houston Second Floor Assembly Room Sherman, Texas

on Thursday, August 13, 2009. Both workshops will be identical, one held at 9:00 AM and the other at 5:00 PM to provide ample opportunity for public input and comment on the development of mitigation action strategies to reduce the impact of disaster on the people and property in Grayson County.

This is one of the steps necessary to develop the Grayson County Hazard Mitigation Action Plan. The Planning Committee working in the development of this plan includes representatives of Grayson County and incorporated communities within the county.

Upon completion, the Grayson County Hazard Mitigation Action Plan will be adopted by the participating jurisdictions and submitted to the Governor's Division of Emergency Management and FEMA for approval. State and federal approval of the plan will allow the participating jurisdictions to receive state and federal hazard mitigation funding to assist communities with implementing local hazard mitigation projects.

This meeting will be open to the public and additional information may be obtained by contacting:

Sarah E. Somers County Emergency Management Coordinator Grayson County, 100 W. Houston, Sherman, TX 75090 Office 903.813.4217 Fax 903.893.5207 Email somerss@co.grayson.tx.us

ta shows into two ent hires y quickly, the jobs the law, who have ncy for a fore sucs.

n cartels' neaper to ral thouwa load; by than the ship-Stewart ce presibiligence na recent are sim-



LIFE

ty

80111

com

orsed ms have



PUBLIC NOTICE

Two separate workshop opportunities for the Grayson County Community Mitigation Action Team and the public will be offered at the:

Grayson County Courthouse 100 W. Houston Second Floor Assembly Room Sherman, Texas

on Thursday, August 13, 2009. Both workshops will be identical, one held at 9:00 AM and the other at 5:00 PM to provide ample opportunity for public input and comment on the development of mitigation action strategies to reduce the impact of disaster on the people and property in Grayson County.

This is one of the steps necessary to develop the Grayson County Hazard Mitigation Action Plan. The Planning Committee working in the development of this plan includes representatives of Grayson County and incorporated communities within the county.


Upon completion, the Grayson County Hazard Mitigation Action Plan will be adopted by the participating jurisdictions and submitted to the Governor's Division of Emergency Management and FEMA for approval. State and federal approval of the plan will allow the participating jurisdictions to receive state and federal hazard mitigation funding to assist communities with implementing local hazard mitigation projects.


This meeting will be open to the public and additional information may be obtained by contacting:


Sarah E. Somers
County Emergency Management Coordinator
Grayson County, 100 W. Houston, Sherman, TX 75090
Office 903.813.4217
Fax 903.893.5207
Email somerss@co.grayson.tx.us

FEMA's STAPLEE Criteria

| S | <u>S</u> ocial | The public must support the overall implementation strategy and specific mitigation actions. |
|---|------------------------|---|
| Т | <u>T</u> echnical | Is the proposed action technically feasible, help to reduce losses in the long term, and has minimal secondary impacts? |
| A | <u>A</u> dministrative | Determine is the Jurisdictions have the personnel and administrative capabilities necessary to implement the action or whether outside help will be needed. |
| Р | <u>P</u> olitical | Are the actions politically favored? |
| L | <u>L</u> egal | Are there perceived legal problems in implementing the actions? |
| E | <u>E</u> conomic | Does implementing the action make economic sense? |
| Ε | <u>E</u> nvironmental | Do the actions have adverse environmental effects? |



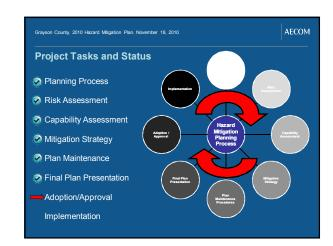

















Meeting Minutes

Subject Third Meeting with Planning Committee

Project reference Grayson County Hazard Mitigation Plan

Place Grayson County Courthouse, 2nd Floor, Assembly Room

Meeting date August 13, 2009

Attendees (Attached List)

Date prepared August 17, 2009

Prepared by Elizabeth Yañez

Distribution: Sarah Somers, AECOM team, file

9 am meeting- Open to all jurisdictions

Attendees (sign in sheets attached)

Grayson County
 City of Sadler
 City of Tioga

- City of Van Alstyne - City of Whitesboro

- City of Southmayd - TCOG

- Town of Pottsboro - Tx Agrilife Extension

- Sara Somers opened the meeting and described the objectives of the planning meeting.
- Each participant was handed a summary of Grayson County's vulnerability to each of the hazards analyzed, a National Flood Insurance Program (NFIP) questionnaire, and a packet of worksheets for developing mitigation goals.
- Aiza Jose described the National flood Insurance Program and asked each
 participant to fill out the NFIP worksheet pertaining to their knowledge of their
 jurisdictions participation in the NFIP program.

- Aiza Jose introduced the exercise for developing mitigation goals and actions.
 Examples were provided of hazards and possible mitigation actions relating to those hazards.
- The FEMA STAPLEE criteria for developing the mitigation actions were presented.
- Workshop participants filled out packets relating their particular jurisdictions and were encouraged to research past occurrences in order to develop effective mitigation actions for each hazard (two actions per hazard).
- Sara Somers requested that packets and any additional supporting information be received by August 21, 2009.

11 am- County Commissioners Meeting

Attendees (sign in sheet attached)

- Grayson County Precinct 1
- Grayson County Precinct 2
- Grayson County Precinct 3
- Grayson County Precinct 4
- Sara Somers opened the meeting and described the objectives of the planning meeting.
- Brenda Gasperich introduced the exercise for developing mitigation goals and actions. Examples were provided of hazards and possible mitigation action relating to those hazards.
- Each participant was handed a summary of Grayson County's vulnerability to each of the hazards analyzed, and a packet of worksheets for developing mitigation goals.
- The FEMA STAPLEE criteria for developing the mitigation actions were presented.
- Workshop participants filled out the mitigation actions packets relating their particular jurisdictions and were encouraged to research past occurrences in order to develop effective mitigation actions for each hazard (two actions per hazard).
- Flooding was identified as a common primary hazard for all precincts. Other hazards mentioned include wildfire, windstorms, and winter storms.
- Individual precincts identified specific areas with drainage issues (Choctaw Creek, Iron Ore Creek, and Lake Ray Roberts) and highlighted the areas on a map.
- Increase in public awareness was discussed as a primary mitigation action.
- Workshop participants filled out packets relating their particular precincts and were encouraged to research past occurrences in order to develop effective mitigation actions for each hazard (two actions per hazard).
- Upon closing, Sara Somers requested that packets and any additional supporting information be received by August 21, 2009

2 pm- City of Denison

Attendees – City of Denison's representatives (Sign in sheet attached)

- Sara Somers opened the meeting and described the objectives of the planning meeting.
- Each participant was handed a summary of Grayson County's vulnerability to each of the hazards analyzed, a NFIP questionnaire, and a packet of worksheets for developing mitigation goals.
- The FEMA STAPLEE criteria for developing the mitigation actions were presented.
- Aiza Jose introduced the exercise for developing mitigation goals and actions.
 Examples were provided of hazards and possible mitigation actions relating to those hazards.
- Aiza Jose described the wildland urban interface (WUI) areas especially located in and around Denison. Participants were encouraged to review the WUI data and add additional areas or state concerns about the data presented based on their knowledge of Denison.
- Actions from Denison's previous mitigation plan were reviewed and discussed.
- Flooding was identified as a low priority for Denison. Fire chief Gordon Weger mentioned that many of the flooding issue in the city have been addressed in the past. Other topics discussed were public awareness, wildland fires, burn bans, and tornado warning systems in newly developed areas.
- Workshop participants filled out the mitigation goals and actions packet relating to the City of Denison and were encouraged to research past occurrences in order to develop effective mitigation actions for each hazard (two actions per hazard).
- Upon closing, Sara Somers requested that packets and any additional supporting information be received by August 21, 2009.

3 pm City of Sherman

Attendees – City of Sherman's representatives (Sign in sheet attached)

- Sara Somers opened the meeting and described the objectives of the planning meeting.
- Each participant was handed a summary of Grayson County's vulnerability to each of the hazards analyzed, a NFIP questionnaire, and a packet of worksheets for developing mitigation goals.
- The FEMA STAPLEE criteria for developing the mitigation actions were presented.
- Aiza Jose introduced the exercise for developing mitigation goals and actions.
 Examples were provided of hazards and possible mitigation action relating to those hazards.
- Actions from Sherman's previous mitigation plan were reviewed and discussed.
- Main drainage/flooding concerns discussed included the four flood control lakes (Baker, Dean Gilbert, and 2 unnamed), SH289, Cam Corners & Mulberry underpass

- Workshop participant was instructed to fill out the mitigation goals and actions
 packet relating to Sherman and was encouraged to research past occurrences in
 order to develop effective mitigation actions for each hazard (two actions per
 hazard).
- Upon closing, Sara Somers requested that packets and any additional supporting information be received by August 21, 2009.

5 pm meeting- Open to all jurisdictions

Attendees (sign in sheet attached)

- City of Southmayd
- City of Knollwood
- Sara Somers opened the meeting and described the objectives of the planning meeting.
- Each participant was handed a summary of Grayson County's vulnerability to each of the hazards analyzed, a NFIP questionnaire, and a packet of worksheets for developing mitigation goals.
- The FEMA STAPLEE criteria for developing the mitigation actions were presented.
- Aiza Jose introduced the exercise for developing mitigation goals and actions.
 Examples were provided of hazards and possible mitigation actions relating to those hazards.
- Workshop participants were instructed to fill out the mitigation goals and actions
 packet relating to their jurisdictions and were encouraged to research past
 occurrences to develop effective mitigation actions for each hazard (two actions
 per hazard).
- Upon closing, Sara Somers requested that packets and any additional supporting information be received by August 21, 2009.

Meeting Schedule

Location of Planning Sessions

Grayson County Courthouse Second Floor, **Assembly Room** 100 W. Houston Sherman, Texas

Upcoming Planning Sessions Dates

August 13, 2009

- 9:00 a.m. Grayson County Community Mitigation Planning Team & Public Workshop (Click Here for Additional Info)
- 1100 a.m. Mitigation Action Planning Workshop for Commissioners, Foremen, County Planner, County Flood Plain Manager and NCRS
- 2:00 p.m. Mitigation Action Planning Workshop for the City of Denison
- 3:00 p.m. Mitigation Action Planning Workshop for the City of Sherman
- 5:00 p.m. Grayson County Community Mitigation Planning Team & Public Workshop (duplicate of 9:00 AM Workshop (Click Here for Additional Info)

August 20, 2009 - No Meeting

August 27, 2009 – No meeting (OEM in training with team out of town)

September 03, 2009 - 9:00 AM (continuation of review of Annex Q which will begin with LEPC at 8:00 AM)

Other Meetings



100 W. Houston, Third Floor, Sherman, Texas 75090 Telephone: 903-813-4217 Facsimile: 903-893-5207

SIGN IN SHEET FOR:

Community Mitigation Planning Team Meeting;

Capability Assessment Technical Assistance Meeting

Date: June 4, 2009

Location: Grayson County Courthouse, 2nd Floor, Assembly Room

Page / of <u>7</u>

| Name and Address (print) | Agency | Phone # | Email | Signature |
|--------------------------|-------------------|-----------------------|--|--------------|
| VAN PRICK | Grazia Cong | (903) 813 .425 | Pricel (O Co gray wo sixu) | VaPi |
| Lessie Liles | Tyson | | Jessie Liles@ Tyson .com | |
| Virginia Hughes | Grayson County | | hughesv@co.graxson.tx.us | |
| Joyce White | Texas Agridia Ext | 903-813-423 | jawhite Oten. cdo | |
| Jim White | Cerayson Co. H.D. | 903-821-1341 | white; & co.geogeon. Tx. us wardelld@co.grayson.tx.us | Phylic |
| Olvise Wardell | Cerayson Co. H.D. | 903-465-2898 7-237 | wardelld@co.grayson.tx.us | Sens abhille |



100 W. Houston, Third Floor, Sherman, Texas 75090 Telephone: 903-813-4217 Facsimile: 903-893-5207

SIGN IN SHEET FOR:

Community Mitigation Planning Team Meeting;

Capability Assessment Technical Assistance Meeting

Date: June 4, 2009

Location: Grayson County Courthouse, 2nd Floor, Assembly Room

Page 2 of 7

| Name and Address (print) | Agency | Phone # | Email | Signature |
|--------------------------|----------------|--------------------|--------------------------------|------------------|
| JOHN CHERRY | HOWE P.D. | 903815968 | HOWEPOLICS & VENZON. NET | 200 |
| Kevin Price | CATY of Gunter | 603 | Kprice 203 @howail.com | Hem Pui |
| BILL KINDSAY | VC06 | 903 814 9348 | blindsay 84 @ Carthlink net | Dilly |
| MICHAEL MARTER | WHITESBORG | 903-564-3311 | MULARTER E WHITESTOROTEXAS. | an Michael Man & |
| | | | | |



100 W. Houston, Third Floor, Sherman, Texas 75090 Telephone: 903-813-4217 Facsimile: 903-893-5207

SIGN IN SHEET FOR:

Community Mitigation Planning Team Meeting;

Capability Assessment Technical Assistance Meeting

Date: June 4, 2009

Location: Grayson County Courthouse, 2nd Floor, Assembly Room

Page___3__ of __________

| Name and Address (print) | Agency | Phone # | Email | Signature |
|--------------------------|---------------------------------------|--------------------|-------------------------------|--------------|
| KEVIN M. FARLEY | City of Pottshiro | 2781 | 1Cfarley@fotalnef.us | Knin Motally |
| Lyca Lubar | Texas Agri R. T. Top | | | |
| Mary Burchan | Sherwood Shores Thishbarhood Water | 903-821- 1,7110 | mareglierchama vereign net | Mary Buchan |
| Dow Burcham | 11 | 903-267 5265 | dburc 13 @ verijon. net | Don Barcham |
| HENRY COURTHAN | CITY OF SWIHMAYD | (903) 868-1212 | HOUDEHLAUGRISH. COM | 2h Bu |



100 W. Houston, Third Floor, Sherman, Texas 75090 Telephone: 903-813-4217 Facsimile: 903-893-5207

SIGN IN SHEET FOR:

Community Mitigation Planning Team Meeting;

Capability Assessment Technical Assistance Meeting

Date: June 4, 2009

Location: Grayson County Courthouse, 2nd Floor, Assembly Room

Page $\frac{4}{3}$ of $\frac{7}{3}$

| Name and Address (print) | Agency | Phone # | Email | Signature |
|----------------------------|---------------------------------------|---------------|-----------------------------|------------|
| THOMAS CARTER BALLS P.D | Brus PD | 903-965-7744 | beuspal & texama, NET | Iw Cart |
| Scott Taylor | Whitesberro PD | 963564 3585 | STAYLOR @ Whitsboro Texas. | m Jgl |
| Jim White | Carrer C. Societ | 8902.001- 211 | white e conglayon. Tx. v | Mere) Line |
| Brett Acterban | Pottsburg P.D. | | Pe+tsbaro P. D. P. Yeles C- | |
| 7/2/ | e e e e e e e e e e e e e e e e e e e | | | |



100 W. Houston, Third Floor, Sherman, Texas 75090 Telephone: 903-813-4217 Facsimile: 903-893-5207

SIGN IN SHEET FOR:

Regular Emergency Planning Session: 6/24 Exercise Preparations

Mitigation Planning: Technical Assistance for Capabilities Assessment

Date: June11, 2009, 9 AM Location: Grayson County Courthouse, 2nd Floor, Assembly Room

Page__/_ of ________

| Name and Address (print) | Agency | Phone # | Email | Signature |
|-----------------------------|---------------------|--------------|-------------------------|--|
| VAN PRICK | Grayes & Coung | (903) 4655LL | price/ @ Co.granu. 120) | V- Pri |
| David Compror | | 903-465-1330 | | 20 Poston |
| JOHN CHERRY | HOWE P.D. | B3532-9971 | | To the same of the |
| Vilmen KINSEY | GRAJSON CTY ARES | 80)-575-1872 | | ant Sin |
| 1 Homms ARTER | \supset | 903-965-7744 | | Sw Cart |